DONALDSON AND ABEL COAL MINES

Quarterly Noise Monitoring Quarter Ending March 2019

Prepared for:

Donaldson Coal Pty Ltd PO Box 675 Green Hills 2320



PREPARED BY

SLR Consulting Australia Pty Ltd
ABN 29 001 584 612
10 Kings Road
New Lambton NSW 2305 Australia
(PO Box 447 New Lambton NSW 2305 Australia)
T: +61 2 4037 3200

E: newcastleau@slrconsulting.com www.slrconsulting.com

BASIS OF REPORT

This report has been prepared by SLR Consulting Australia Pty Ltd with all reasonable skill, care and diligence, and taking account of the timescale and resources allocated to it by agreement with Donaldson Coal Pty Ltd (the Client). Information reported herein is based on the interpretation of data collected, which has been accepted in good faith as being accurate and valid.

This report is for the exclusive use of the Client. No warranties or guarantees are expressed or should be inferred by any third parties. This report may not be relied upon by other parties without written consent from SLR

SLR disclaims any responsibility to the Client and others in respect of any matters outside the agreed scope of the work.

DOCUMENT CONTROL

Reference	Date	Prepared	Checked	Authorised
Q73-630.01053-R1D1	24 January 2020	Jordan Murray	Martin Davenport	Martin Davenport



CONTENTS

1	INTRODUCTION	5
1.1	Background	5
1.2	Objectives of this Report	5
1.3	Acoustic Terminology	5
2	DEVELOPMENT CONSENT PROJECT APPROVAL	5
2.1	Donaldson Coal Mine Development Consent Conditions	6
2.2	Abel Coal Mine – Project Approval	7
3	NOISE MONITORING METHODOLOGY	13
3.1	General Requirements	13
3.2	Monitoring Locations	13
3.3	Unattended Continuous Noise Monitoring	14
3.4	Operator Attended Noise Monitoring	14
4	OPERATOR ATTENDED NOISE MONITORING	14
4.1	Results of Operator Attended Noise Monitoring	14
4.2	Operator Attended Noise Monitoring Summary	20
4.2.1	Donaldson Mine	20
4.2.2	Abel Coal Mine	20
4.3	Compliance Assessment and Discussion of Results	20
4.3.1	Operations	20
4.3.2	Sleep Disturbance	21
5	UNATTENDED CONTINUOUS NOISE MONITORING	22
5.1	Results of Unattended Continuous Noise Monitoring	22
5.2	Long term Unattended Continuous Monitoring Summary for Donaldson Mine and Abel Coal Mine	23
5.2.1	Ambient LA90 Noise Levels	
5.2.1.1	Baseline	27
5.2.1.2	Previous Quarter	28
5.2.1.3	Coinciding Period Last Year	29
5.2.2	Ambient LA10 Noise Comparison	29
5.2.2.1	Baseline	33
5.2.2.2	Previous Quarter	34
5.2.2.3	Coinciding Period Last Year	35
5.3	Rail Noise Monitoring	36



CONTE	NTS	
6	CONCLUSION	36
DOCLIN	MENT REFERENCES	
DOCON	MENT REFERENCES	
TABLES		
Table 1	Monitoring Locations	13
Table 2	Location D, Black Hill School, Black Hill	15
Table 3	Location F, Lot 684 Black Hill Road, Black Hill	16
Table 4	Location G, 156 Buchannan Road, Buchannan	17
Table 5	Location I, Magnetic Drive, Ashtonfield	18
Table 6	Location J, Parish Drive, Thornton	
Table 7	Location L, Kilshanny Ave, Ashtonfield	
Table 8	Compliance Noise Assessment – Operations	
Table 9	Compliance Noise Assessment – Sleep Disturbance	
Table 10	Noise Logger and Noise Monitoring Locations	
Table 11	Unattended Continuous Noise Monitoring Ambient Noise Levels (dBA)	
Table 12	LA90 Results Comparison – Baseline	
Table 13	LA90 Results Comparison – Previous Quarter	
Table 14	LA90 Results Comparison – Coinciding Period Last Year	
Table 15	LA10 Results Comparison – Baseline	
Table 16	LA10 Results Comparison – Previous Quarter	
Table 17	LA10 Result Comparison – Coinciding Period Last Year	
Table 18	Coal Train Loading Operations Log	36
FIGURES		
Figure 1	Long term Daytime LA90 Noise Levels	24
Figure 2	Long term Evening LA90 Noise Levels	
Figure 3	Long term Night-time LA90 Noise Levels	
Figure 4	Long term Daytime LA10 Noise Levels	
Figure 5	Long term Evening LA10 Noise Levels	
Figure 6	Long term Night-time LA10 Noise Levels	32
APPENDIC	ES	
Appendix	A Acoustic Terminology	
	R Calibration Certificates	



Appendix C Noise Monitoring Locations Appendix D Statistical Ambient Noise Levels

1 Introduction

1.1 Background

Donaldson Coal Pty Ltd has commissioned SLR Consulting Australia Pty Ltd (SLR) to conduct quarterly noise monitoring surveys for the Donaldson Coal Mine and Abel Coal Mine during the December 2018 quarter in accordance with the Abel Mine Project Noise Monitoring Program, dated 12 August 2014.

1.2 Objectives of this Report

The objectives of the noise monitoring survey for this operating quarter were as follows:

- Measure the ambient noise levels at six focus receptor locations (potentially worst affected) surrounding Donaldson Coal Mine and Abel Coal Mine.
- Qualify all sources of noise within each of the attended surveys, including estimated contribution or maximum level of individual noise sources.
- Assess the noise emissions of Donaldson Coal Mine and Abel Coal Mine with respect to the limits contained in the Development Consent.

1.3 Acoustic Terminology

The following report uses specialist acoustic terminology. An explanation of common terms is provided in **Appendix A**.

2 Development Consent Project Approval

Development consent was obtained by Donaldson Coal Pty Ltd for the Donaldson Mine in October 1999 following a Commission of Inquiry. Development Consent number N97/00147 was issued by the Minister for Urban Affairs pursuant to Section 101 of the Environmental Planning and Assessment Act 1979 (EP&A Act).

Project Approval (Application No. 05_0136) granted by the Minister of Planning was obtained by Donaldson Coal Pty Ltd for Abel Coal Mine in 2007.

2.1 Donaldson Coal Mine Development Consent Conditions

The Development Consent nominates hours of operation and mine noise emission goals in the Sections entitled "Operation of Development, Condition No. 3(1) and 3(2)", and "Noise and Vibrational Noise Limits: Condition No. 15" as follows:

3.(1) Subject to (2) the approved hours of operation are as follows:

Works	Period	Hours
Construction, including construction of any bunds	Monday to Friday Saturday	7 am to 6 pm 8 am to 1 pm
Mining operations, including mining, haulage of waste to dumps and coal processing	Monday to Friday Saturday, Sunday	24 hours per day 7 am to 6 pm
Road Transportation and stockpiling of coal	7 days per week	24 hours per day
Rail loading of coal	7 days per week	7 am to 10 pm
Maintenance of mobile and fixed plant	7 days per week	24 hours per day
Blasting, not involving closure of John Renshaw Drive	Monday to Saturday	7 am to 5 pm
Blasting, involving closure of John Renshaw Drive	Monday to Saturday	10 am to 2 pm

Notes: Restrictions on Public Holidays are the same as Sundays

(2) The Applicant shall submit a report to the Director-General's satisfaction demonstrating the noise limits in Condition 15 can be met while rail loading of coal is occurring during the period from 6 pm to 10 pm. If that report does not demonstrate that the noise limits can be met to the Director-General's satisfaction, then the hours of operation for rail loading of coal shall be restricted to 7 am to 6 pm."



15. Unless subject to a negotiated agreement in accordance with Condition 23, the Applicant shall ensure that the noise emission from construction or mining operations, when measured or computed at the boundary of any dwelling not owned by the applicant (or within 30 metres of the dwelling, if the boundary is more than 30 metres from the dwelling), shall not exceed the following noise limits:

Location	LA10(15minute) Noise Limits (dBA)			
	Daytime	Night-time		
Beresfield area (residential)	45	35		
Steggles Poultry Farm	50	40		
Ebenezer Park Area	46	41		
Black Hill Area	40	38		
Buchanan and Louth Park Area	38	36		
Ashtonfield Area	41	35		
Thornton Area	48	40		

Note: Daytime is 7 am to 10 pm Monday-Saturday, and 8 am to 10 pm Sundays and Public Holidays. Night-time is 10 pm to 7 am Monday-Saturday, and 10 pm to 8 am Sundays and Public Holidays.

The noise limits apply for prevailing meteorological conditions (winds up to 3 m/s), except under conditions of temperature inversions."

Other Conditions of Consent relevant to noise are as follows:

- 18. The applicant shall survey and investigate noise reduction measures from plant and equipment and set targets for noise reduction in each Annual Environmental Management Report (AEMR), taking into consideration valid noise complaints received in the previous year. The Report shall also include remedial measures.
- 19. The Applicant shall revise the Noise Management Plan as necessary and provide an updated Plan five years after commencement of mining to the Director-General, the independent noise expert (Condition 48), EPA, Councils and the Community Consultative Committee.

2.2 Abel Coal Mine – Project Approval

Approved Operations

The following operations are approved under the Abel Coal Mine Project Approval:

- Extraction of up to 6.1 Mtpa of Run of Mine (ROM) coal from the Abel Underground Coal Mine.
- Transport coal to the existing Bloomfield Coal Handling and Preparation Plant by private haul roads, or by coal conveyor, or by a combination of both methods.
- Operate the Bloomfield Coal Handling Processing Plant (CHPP) to process coal extracted from the Abel Coal Mine and the Bloomfield and Donaldson Coal Mines.
- Transportation of product coal from the Bloomfield site by rail via the Bloomfield rail loading facility.



The Project Approval was modified in June 2010 (05_0136 MOD 1) allowing construction and operation of a downcast ventilation fan. In May 2011 the Project Approval was modified again (05_0136 MOD 2) to allow the construction and operation of an upcast ventilation fan (and associated facilities). In December 2013 the Project Approval was further modified (05_0136 MOD3) to account for the increase in coal extracted including the upgrade of the Bloomfield CHPP.

Consent Conditions

The relevant conditions relating to noise from the Abel Coal Mine approval are reproduced below.

Schedule 4

NOISE

Operational Noise Criteria

1. The Proponent shall ensure that the noise generated by the Project does not exceed the criteria in Table 4 at any residence on privately-owned land.

Table 4: Operational Noise Criteria dB(A)

Location	Receiver Area	Day Evening		Night		
		LAeq(15minute)	LAeq(15minute)	LAeq(15minute)	LA1(1minute)	
Location I	Lord Howe Drive, Ashtonfield	36	36	36	45	
Location K	Catholic Diocese Land	37	37	37	45	
Location L	Kilshanny Avenue Ashtonfield	40	40	40	47	
All other Locations	All other privately owned Residences	35	35	35	45	

Notes:

- To interpret the locations referred to in Table 4, see plan in Appendix 3 (Appendix A).
- Noise generated by the project is to be measured in accordance with the relevant requirements, and exemptions (including certain meteorological conditions), of the NSW Industrial Noise Policy.

These noise criteria do not apply if the Proponent has an Agreement with the relevant landowner to generate higher noise levels, and the proponent has advised the Department in writing of the terms of this agreement.



Construction Noise Criteria

1. The proponent shall ensure that the noise generated during the construction of the downcast ventilation shaft as described in EA (MOD3) does not exceed the criteria in Table 5.

Table 5: Construction Noise Criteria dB(A)

Location	Dassivan	Day
Location	Receiver	LAeq(15minute)
Location R	281 Lings Road, Buttai	50
Location S	189 Lings Road, Buttai	43

Notes:

- The criteria in Table 5 apply only whilst the downcast ventilation shaft is being constructed, and for a maximum of 12 weeks from the commencement of construction.
- To interpret the locations referred to in Table 5, see plan in Appendix 3 (attached to this report as Appendix A).
- Noise generated by the project is to be measured in accordance with the relevant requirements, and exemptions (including certain meteorological conditions), of the NSW Industrial Noise Policy.

However, these noise criteria do not apply if the Proponent has an Agreement with the relevant landowner to generate higher noise levels, and the proponent has advised the Department in writing of the terms of this agreement.

Rail Noise Criteria

1. The proponent shall ensure that the noise from rail movements on the Bloomfield Rail Spur does not exceed the limits in Table 6 at any residence on privately owned land.

Table 6: Rail Spur noise criteria dB (A)

Location	Day Evening Night				
Location	LAeq(period)				
All privately-owned land	55	45	40		

Cumulative Noise Criteria

1. The proponent shall implement all reasonable and feasible measures to ensure that the noise generated by the project combined with noise generated by other mines does not exceed the criteria in Table 7 at any residence on privately-owned land.

Table 7: Cumulative noise criteria dB (A)

Location	Day Evening Night				
Location	LAeq(period)				
All privately-owned land	55	45	40		

Notes: Cumulative noise is to be measured in accordance with the relevant requirements, and exemptions (including meteorological conditions), of the NSW Industrial Noise Policy. Appendix 4 sets out the metrological conditions under which these criteria apply and the requirements for evaluating compliance with these criteria.



Operating Conditions

- 1. The proponent shall:
 - a. Implement best management practise to minimise the construction, operational, road and rail noise of the project;
 - b. Operate an on-site noise management system to ensure compliance with the relevant conditions of this approval;
 - c. Minimise the noise impacts of the project during meteorological conditions under which the noise limits in this consent do not apply (see Appendix 4);
 - d. Only receive and/or dispatch locomotives and rolling stock either on or from the site that are approved to operate on the NSW rail network in accordance with the noise limits in ARTC's EPL (No. 3142);
 - e. Carry out regular monitoring to determine whether the project is complying with the noise criteria and other relevant conditions of approval, to the satisfaction of the Director-General.

Noise Management Plan

- 2. The proponent shall prepare and implement a Noise Management Plan for the project to the satisfaction of the Director-General. This plan must:
 - a. Be prepared in consultation with the EPA, and be submitted to the Director-General for approval within 6 months of the date of approval of MOD 3;
 - b. Describe the measures that would be implemented to ensure compliance with the noise criteria and operating conditions in this approval; Describe the proposed noise management system in detail; and
 - c. Include a monitoring program that:
 - Uses attended monitoring to evaluate the compliance of the project against the noise criteria in this approval;
 - Evaluates and reports on:
 - The effectiveness of the on-site noise management system; and
 - Compliance against the noise operating conditions; and

Defines what constitutes a noise incident, and includes protocol for identifying and notifying the Department and relevant stakeholders of any noise incidents. Appendix 4

Noise Compliance Assessment

Applicable Meteorological Conditions

- 1. The noise criteria in Tables 4 and 7 are to apply under all metrological conditions except the following:
 - a. During periods of rain or hail.
 - b. Average wind speed at microphone height exceeds 5 m/s;
 - c. Wind speeds greater than 3 m/s measured at 10m above ground level; or
 - d. Temperature inversion conditions greater than 3°C/100m.

Determination of metrological conditions



2. Except for wind speed at microphone height, the data to be used for determining metrological conditions shall be that recorded by the meteorological station located on the site.

Compliance monitoring

- 3. Attended monitoring is to be used to evaluate compliance with the relevant conditions of this approval.
- 4. Unless otherwise agreed with the director-general, this monitoring is to be carried out in accordance with the relevant requirements for reviewing performance set out in the NSW Industrial Noise Policy (as amended from time to time), in particular the requirements relating to:
 - a. Monitoring locations for the collection of representative noise data;
 - b. Metrological conditions during which collection of noise data is not appropriate;
 - c. Equipment used to collect noise data, and conformity with Australian Standards relevant to such equipment; and
 - d. Modification to noise data collected, including for the exclusion of extraneous noise and/or penalties for modifying factors apart from adjustments for duration.

Appendix 5

Statement of Commitments

3. Noise

3.1 Construction Activities

The following noise control measures will be implemented prior to commencement of construction of the Abel Underground Mine or the upgrade of the Bloomfield CHPP.

- 1. Maintain all machinery and equipment in working order;
 - a. No construction activities at the Abel pit top will take place on Sundays or Public Holidays;
 - b. Where possible locate noisy site equipment behind structures that act as barriers or at the greatest distance from noise sensitive areas; and
 - c. Orientate equipment so that noise emissions are directed away from noise sensitive areas.

3.2 Noise Control Measures

- a. The following noise control measures will be implemented prior to the mining of coal from the Abel underground Mine:
 - i. Orientation of the ventilation fans away from residential receivers and angle the output parallel to the ground.
 - ii. The sound power level of the front end loader to be used near the portal should not exceed 113 dBA and will be fitted with a noise sensitive reversing alarm.
- b. The following noise control measures will be implemented prior to the Bloomfield CHPP receiving any ROM coal from Able Underground Mine;



i. Noise mitigation works including partial enclosure and noise screening of drives and conveyors of the Bloomfield CHPP to screen residences to the north of the site.

3.2 Monitoring

The Company will implement a Noise Monitoring Program for the Abel Underground Mine and the Bloomfield CHPP, to the satisfaction of the Director-General. The Noise Monitoring Program shall include a combination of real-time and supplementary attended monitoring measures, and a noise monitoring protocol for evaluating compliance with the noise environmental assessment. This plan will be integrated with the monitoring plans for the Tasman, Donaldson and Bloomfield Mines to provide a single integrated Noise Monitoring Program for all 4 mines.

3.4 Continuous Improvement

The Company shall:

a. Report on these investigations and implementation of any new noise mitigation measures on site in the AEMR, to the satisfaction of the Director General.

The operator of the Bloomfield CHPP shall:

- b. Investigate ways to reduce the noise generated by the Bloomfield CHPP, including maximum noise levels which may result in sleep disturbance;
- c. Implement all reasonable and feasible best practice noise mitigation measures on the site; and
- d. Report on these investigations and the implementation of any new noise mitigation measures on site in the AEMR, to the satisfaction of the Director-General.



3 Noise Monitoring Methodology

3.1 General Requirements

The operational noise monitoring program was conducted with reference to Development Consent N97/00147 (Donaldson Coal Mine), Project Approval 05_0136 (Abel Coal Mine), and in accordance with SLR's Report 630.01053.01300-R1 dated 12 August 2014 (Noise Management Plan Abel Underground Mine) and AS 1055-1997 Acoustics - Description and Measurement of Environmental Noise.

All acoustic instrumentation employed throughout the monitoring program has been designed to comply with the requirements of AS IEC 61672.1 – 2004 *Electroacoustics—Sound level meters — Specifications*, AS IEC 61672.2-2004, AS IEC 61672.3-2004 and carried current NATA or manufacturer calibration certificates. Certificates for acoustic instrumentation used during the March 2019 quarter is provided in **Appendix B**.

Instrument calibration was conducted before and after each measurement, with the variation in calibrated levels not exceeding ±0.5 dBA.

3.2 Monitoring Locations

Baseline and preceding operational quarterly surveys have been conducted at 11 locations surrounding the Donaldson Mine and Abel Coal Mine sites. With the experience of these previous surveys, it was decided to concentrate noise monitoring at six focus locations that represent the potentially most noise affected areas from Donaldson Mine and Abel Coal Mine. The details of the monitoring locations are contained within **Table 1**.

It is relevant to note that Donaldson Open Cut Mine has ceased production and all major earthworks on the site have been finalised. Therefore, compliance noise monitoring for the Donaldson Open Cut Mine is no longer required.

Furthermore, Abel mine was placed in Care & Maintenance on 28th April 2016 and there was no operations onsite during the December 2018 noise monitoring period.

Table 1 Monitoring Locations

Noise Monitoring Location	Description
D	Black Hill School, Black Hill
F	Lot 684 Black Hill Road, Black Hill
G	156 Buchannan Road, Buchannan
1	Magnetic Drive, Ashtonfield
J	Parish Drive, Thornton
L	Kilshanny Ave, Ashtonfield

A map giving the approximate location of the noise monitoring sites is contained within Appendix C.



3.3 Unattended Continuous Noise Monitoring

An environmental noise logger was deployed for a minimum of seven days between Wednesday 13 March 2019 and Thursday 21 March 2019 at each of the nominated locations given in **Table 1**.

All unattended monitoring equipment was programmed to continuously record statistical noise level indices in 15 minute intervals including the Lamax, La1, La10, La90, La99, Lamin and Laeq. The statistical noise exceedance levels (Lan) are the levels exceeded for N% of the 15 minute interval. The La90 represents the level exceeded for 90% of the interval period and is referred to as the average minimum or background noise level. The La10 is the level exceeded for 10% of the time and is usually referred to as the average maximum noise level. The Laeq is the equivalent continuous sound pressure level and represents the steady sound level which is equal in energy to the fluctuating level over the interval period. The Lamax is the maximum noise level recorded over the interval.

3.4 Operator Attended Noise Monitoring

Operator attended surveys were conducted at each of the six monitoring locations during the daytime, evening and night-time periods, to verify the unattended logging results and to determine the character and contribution of ambient noise sources.

4 Operator Attended Noise Monitoring

4.1 Results of Operator Attended Noise Monitoring

Operator attended noise measurements were conducted during the evening and night-time period on Tuesday 26 March 2019 and Wednesday 27 March 2019. Operator attended noise measurements were conducted during the daytime period on Wednesday 13 March 2019 and Thursday 21 March 2019. All operator attended noise surveys were conducted using a Brüel & Kjær 2250L integrating sound level meter (s/n: 3003389).

Results of the operator attended noise measurements are given in Table 2 to Table 7.

Ambient noise levels given in the tables include all noise sources such as traffic, insects, birds, and mine operations as well as any other industrial operations.

The tables provide the following information:

- Monitoring location.
- Date and start time.
- Wind velocity (m/s) and Temperature (^oC) at the measurement location.
- Typical maximum (LAmax) and contributed noise levels.

Mine contributions listed in the tables are from the Abel Coal Mine and are stated only when a contribution could be quantified.



Table 2 Location D, Black Hill School, Black Hill

Period	Date/ Start time/ Weather	Primary Noise Descriptor (dBA re 20 μPa)				Description of Noise Emission, Typical			
renou		LAmax	LA1	LA10	LA90	LAeq	Maximum Noise Levels (LAmax — dBA)		
Day	13/03/2019 13:00	78	68	56	44	56	Road traffic 50-78		
Day	26°C 2 m/s SE	Estim		Mine Nois Inaudible		ution	- Birdsong 45-60 Abel Mine Inaudible		
Fuening	26/03/2019 18:14	72	63	57	40	53	Road traffic 41-72 Birdsong 51-62		
Evening	Evening 23°C 1.5 m/s SE		Estimated Abel Mine Noise Contribution Inaudible				School air-conditioner 39 Abel Mine Inaudible		
	26/03/2019 22:00	79	58	43	39	57	Insects 38		
Night	18°C 1 m/s S	Estimated Abel Mine Noise Contribution Inaudible				Traffic 40-79 Abel Mine Inaudible			



Table 3 Location F, Lot 684 Black Hill Road, Black Hill

Period	Date/ Start time/ Weather	Primary Noise Descriptor (dBA re 20 μPa)					Description of Noise Emission, Typical
		LAmax	LA1	LA10	LA90	LAeq	Maximum Noise Levels (LAmax — dBA)
	13/03/2019 13:30	83	66	56	45	55	Road Traffic 49-83
Day	26°C 1 m/s SSE	Estimated Abel Mine Noise Contribution Inaudible				Birdsong 45-66 Abel Mine Inaudible	
	26/03/2019 18:39	74	67	58	38	55	Road Traffic 51-74 Insects 47
Evening	22°C 1 m/s SE	Estimated Abel Mine Noise Contribution Inaudible				Abel Mine Inaudible	
	26/03/2019 22:22	68	64	55	33	52	Road traffic 42-68
Night	18°C 1 m/s S	Estimated Abel Mine Noise Contribution Inaudible				Insects 39-41 Abel Mine Inaudible	



Table 4 Location G, 156 Buchannan Road, Buchannan

Period	Date/			Noise De A re 20 μ	Description of Noise Emission, Typical		
	Start time/ Weather	LAmax	LA1	LA10	LA90	LAeq	Maximum Noise Levels (LAmax — dBA)
Day	13/03/2019 16:10	67	58	54	46	51	Wind related noise 60-67
Day	27°C 2 m/s SE			Mine Noi Inaudible		bution	Abel Mine Inaudible
Fuening	26/03/2019 19:54	71	66	62	37	57	Road traffic 38-71
Evening	20°C 1 m/s SE	Estima		Mine Noi Inaudible	Abel Mine Inaudible		
27/03/2019 00:26 17°C 1 m/s SE		89	89 77 49 36 63		63	Road traffic 50-89	
		Estima	Estimated Abel Mine Noise Contribution Inaudible				Insects 34 Abel Mine Inaudible



Table 5 Location I, Magnetic Drive, Ashtonfield

Period	Date/			Noise De A re 20 μ			Description of Noise Emission, Typical
	Start time/ Weather	LAmax	LA1	LA10	LA90	LAeq	Maximum Noise Levels (LAmax — dBA)
Day	21/03/2019 11:15	75	69	62	47	68	Road traffic 53-75 Birdsong 62-69
Day 25°C Calm		Estima		Mine Noi Inaudible		bution	Abel Mine Inaudible
Fuening	26/03/2019 20:51	68	53	45	41	45	Road traffic 42-68 Insects 39
Evening	19°C 1 m/s SE	Estimated Abel Mine Noise Contribution Inaudible					Domestic noise 46-51 Abel Mine Inaudible
27/03/2019 01:18	70	58	50	36	47	Road traffic 40-48 Insects 36-38	
Night	18°C 1 m/s S	Estima		Mine Noi Inaudible		bution	Dog barking 68-70 Abel Mine Inaudible



 Table 6
 Location J, Parish Drive, Thornton

Period	Date/			Noise De A re 20 μ			Description of Noise Emission, Typical
	Start time/ Weather	LAmax	LA1	LA10	LA90	LAeq	Maximum Noise Levels (LAmax — dBA)
Day	21/03/2019 11:54		44	37	32	39	Electric fence 31-33
Day 27°C 1 m/s SW		Estima		Mine Noi Inaudible		bution	Birdsong 37-56 Abel Mine Inaudible
Fuening	26/03/2019 20:51	59	44	40	37	39	Road traffic 37-41 Insects 35
Evening	19°C 1 m/s SE	Estimated Abel Mine Noise Contribution Inaudible					Animal 59 Abel Mine Inaudible
27/03/2019 01:45	50	44	41	34	38	Road traffic 43-46 Insects 38-42	
Night	18°C 1 m/s S	Estima		Mine Noi Inaudible		bution	Animal 50 Abel Mine Inaudible



Table 7 Location L, Kilshanny Ave, Ashtonfield

Period	Date/ Start time/ Period/			Noise De A re 20 μ			Description of Noise Emission, Typical	
	Weather	LAmax	LA1	LA10	LA90	LAeq	Maximum Noise Levels (LAmax — dBA)	
13/03/2019	74	61	56	42	52	Road traffic 40-74		
Day 16:5624°C 2 m/s SE		Estima		Mine Noi Inaudible		bution	Birdsong 53-61 Abel Mine Inaudible	
Fuoning	26/03/2019 20:26	80	65	47	41	59	Road traffic 41-80	
Evening	19°C 1 m/s SE	Estimated Abel Mine Noise Contribution Inaudible					Abel Mine Inaudible	
27/03/2019 00:54		58	58 48 46 46 44			44	Road traffic 32-40 Insects 40-44	
Night	17°C 1 m/s SE	Estima		Mine Noi Inaudible	Dog barking 58 Abel Mine Inaudible			

4.2 Operator Attended Noise Monitoring Summary

4.2.1 Donaldson Mine

Donaldson Open Cut Mine has ceased production and all major earthworks on the site have been finalised. Therefore, compliance noise monitoring for the Donaldson Open Cut Mine is no longer required.

4.2.2 Abel Coal Mine

Abel mine was placed in Care & Maintenance on 28th April 2016 and there was no operations onsite, excluding that from the Bloomfield CHPP which operates under the Abel Coal Mine project consent conditions.

The Bloomfield CHPP stockpile area was not audible during all operator attended noise surveys. Noise generated by local and distant traffic was a significant contributor to ambient noise levels at all monitored locations as well as 'natural' noises such as birds, insects.

4.3 Compliance Assessment and Discussion of Results

4.3.1 Operations

Results of the operational compliance assessment are given in Table 8.



Table 8 Compliance Noise Assessment – Operations

Location	Estimated Contribution	Abel LAeq(15 on dBA	minute)	Consent Condition		ons Complia		ance	
	Day	Eve	Night	Day	Eve	Night	Day	Eve	Night
D – Black Hill School, Black Hill	Inaudible	Inaudible	Inaudible	35	35	35	Yes	Yes	Yes
F – Black Hill Road, Black Hill	Inaudible	Inaudible	Inaudible	35	35	35	Yes	Yes	Yes
G – Buchanan Road, Buchanan	Inaudible	Inaudible	Inaudible	35	35	35	Yes	Yes	Yes
I – Magnetic Drive, Ashtonfield	Inaudible	Inaudible	Inaudible	36	36	36	Yes	Yes	Yes
J – Parish Drive, Thornton	Inaudible	Inaudible	Inaudible	35	35	35	Yes	Yes	Yes
L – Kilshanny Ave, Ashtonfield	Inaudible	Inaudible	Inaudible	40	40	40	Yes	Yes	Yes

Results presented in **Table 8** indicate that compliance with the relevant consent conditions was achieved at all noise monitoring locations during all periods.

4.3.2 Sleep Disturbance

Results of the sleep disturbance compliance assessment are given in Table 9.

Table 9 Compliance Noise Assessment – Sleep Disturbance

Location	Estimated Bloomfield LA1(1minute) Contribution dBA	Consent Conditions LA1(1minute) dBA	Compliance
D – Black Hill School, Black Hill	Inaudible	45	Yes
F – Black Hill Road, Black Hill	Inaudible	45	Yes
G – Buchanan Road, Buchanan	Inaudible	45	Yes
I – Lord Howe Drive, Ashtonfield	Inaudible	45	Yes
J – Parish Drive, Thornton	Inaudible	45	Yes
L – Kilshanny Ave, Ashtonfield	Inaudible	47	Yes

Results presented in **Table 9** indicate that compliance with the sleep disturbance consent conditions was achieved at all noise monitoring locations during the night-time noise surveys.

5 Unattended Continuous Noise Monitoring

5.1 Results of Unattended Continuous Noise Monitoring

Unattended continuous noise monitoring was conducted between 13 March 2019 and Monday 21 March 2019 at each of the six monitoring locations given in **Table 10**.

Table 10 Noise Logger and Noise Monitoring Locations

Location	Noise Logger Serial Number	Date of Logging
D – Black Hill School, Black Hill	ARL EL-316 16-207-050	13 March 2019 - 21 March 2019
F – Black Hill Road, Black Hill	ARL EL-316 16-203-505	13 March 2019 - 21 March 2019
G – Buchanan Road, Buchanan	ARL EL-316 16-203-508	13 March 2019 - 21 March 2019
I – Magnetic Drive, Ashtonfield	ARL EL-316 16-203-525	13 March 2019 - 21 March 2019
L – Kilshanny Ave, Kilshanny	ARL EL-316 16-103-494	13 March 2019 - 21 March 2019
J – Parish Drive, Thornton	SVAN 957 27522	13 March 2019 - 21 March 2019

The unattended ambient noise logger data from each monitoring location are presented graphically on a daily basis and are attached as **Appendix C**. A summary of the results of the unattended continuous noise monitoring is given in **Table 11**.

The ambient noise level data quantifies the overall noise level at a given location independent of its source or character.

The measured ambient noise levels were divided into three periods representing day, evening and night as designated in the NSW Noise Policy for Industry (NPfI).

Precautions were taken to minimise influences from extraneous noise sources (eg optimum placement of the loggers away from creeks, trees, houses, etc), however, not all these sources or their effects can be eliminated. This is particularly the case during the warmer times of year when noise from insects, frogs, birds and other animals can become quite prevalent.

Weather data for the subject area during the noise monitoring period was provided by Bloomfield Colliery. Noise data during periods of any rainfall and/or wind speeds in excess of 5 m/s were discarded in accordance with NPfl weather affected data exclusion methodology.

Table 11 Unattended Continuous Noise Monitoring Ambient Noise Levels (dBA)

Location	Period	Primary No	oise Descripto	or (dBA re 20	μΡΑ)
		LA1	LA10	LA90	LAeq
	Day	68	58	41	58
D Black Hill School, Black Hill	Evening	62	52	41	54
	Night	55	50	40	52
_	Day	71	57	43	59
F Lot 684 Black Hill Road, Black Hill	Evening	63	53	35	54
Lot 664 Black Till Road, Black Till	Night	59	52	33	52
	Day	51	48	38	49
G 156 Buchanan Road, Buchanan	Evening	48	45	36	45
130 Buchanan Noua, Buchanan	Night	45	41	32	44
	Day	71	63	44	67
I 49 Magnetic Drive, Ashtonfield	Evening	61	47	39	57
43 Wagnetic Drive, Ashtonnelu	Night	52	48	38	50
	Day	33	53	33	52
L 17 Kilshanny Ave, Ashtonfield	Evening	3	50	33	53
17 Kilonanny Ave, Ashtonnela	Night	43	61	43	59
	Day	-	-	-	-
J 220 Parish Drive, Thornton ¹	Evening	-	-	-	-
220 Farisii Diive, Illollitoli	Night	-	-	-	-

^{1.} Due to a technical error, no unattended monitoring data was available for Location J.

5.2 Long term Unattended Continuous Monitoring Summary for Donaldson Mine and Abel Coal Mine

5.2.1 Ambient LA90 Noise Levels

The long term ambient LA90 noise levels collected from each monitoring location are presented graphically in **Figure 2** and **Figure 3** for the daytime, evening and night-time periods respectively.

Figure 1 Long term Daytime Lago Noise Levels

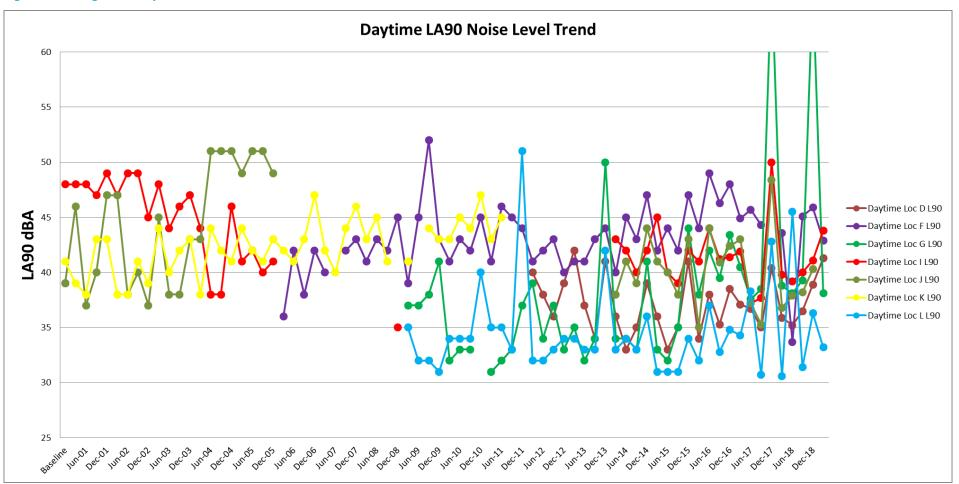




Figure 2 Long term Evening LA90 Noise Levels

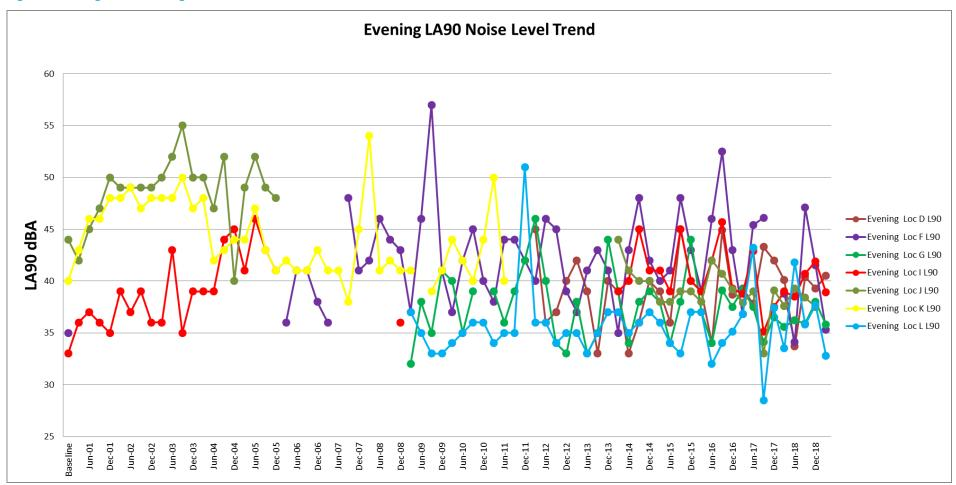
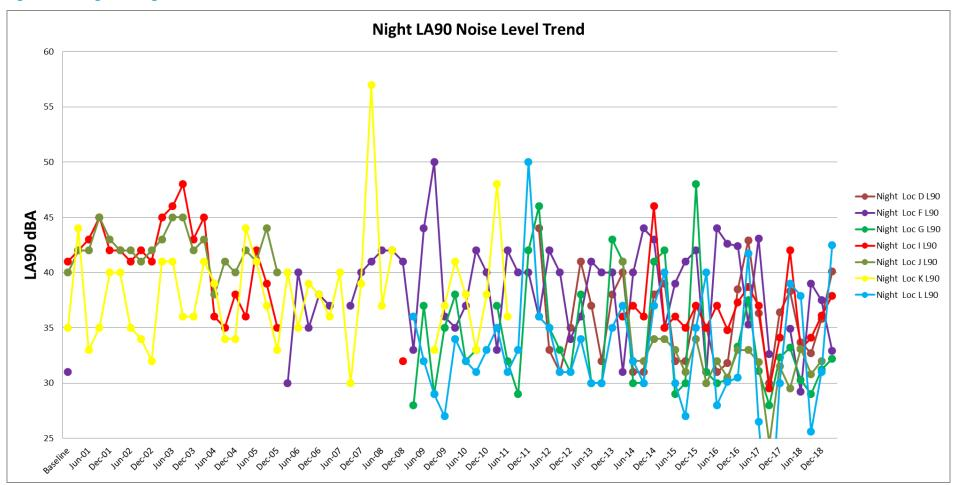




Figure 3 Long term Night-time Lago Noise Levels



5.2.1.1 Baseline

The summary of results in **Table 12** shows the ambient Lago noise levels recorded for the current monitoring period compared to the levels recorded during the baseline monitoring process (ie. prior to commencement of mining operation at Donaldson).

Table 12 LA90 Results Comparison – Baseline

Monitoring Location	Period ¹	Long term Nig Noise Levels	tht-time LA90	Difference dB ³	
		Baseline	March 2019		
_	Day	N/A ²	41	N/A	
D Black Hill School, Black Hill	Evening	N/A ²	41	N/A	
Black Hill School, Black Hill	Night	N/A ²	40	N/A	
F	Day	39	43	4	
Lot 684 Black Hill Road,	Evening	35	35	0	
Black Hill	Night	31	33	2	
G	Day	N/A ²	38	N/A	
156 Buchanan Road,	Evening	N/A ²	36	N/A	
Buchanan	Night	N/A ²	32	N/A	
I	Day	48	44	-4	
49 Magnetic Drive,	Evening	33	39	6	
Ashtonfield	Night	41	38	-3	
L	Day	N/A ²	33	N/A	
17 Kilshanny Ave,	Evening	N/A ²	33	N/A	
Ashtonfield	Night	N/A ²	43	N/A	
	Day	39	-	-	
J 220 Parish Drive, Thornton	Evening	44	-	-	
220 i arisii brive, mornitori	Night	40	-	-	

Note 1: Periods are as detailed the NPfl and are Daytime - 7.00 am to 6.00 pm Monday to Saturday, 8.00 am to 6.00 pm Sunday; Evening - 6.00 pm 10.00 pm; Night - 10.00 pm to 7.00 am pm Monday to Saturday, 10.00 pm to 8.00 am Sunday.

Note 2: No data was available during baseline measurements, no comparisons can be made.

Note 3: Rounded to the nearest whole dB.

5.2.1.2 Previous Quarter

Table 13 presents the ambient Lago noise levels recorded for the current monitoring period compared to those measured in the previous monitoring period.

Table 13 LA90 Results Comparison – Previous Quarter

Manifestina Landian	Davis d	Long term Nig Noise Levels	tht-time LA90	Difference dD?
Monitoring Location	Period ¹	December 2018	March 2019	Difference dB ²
	Day	39	41	2
D Black Hill School, Black Hill	Evening	39	41	2
Black Till School, Black Till	Night	36	40	4
F	Day	46	43	-3
Lot 684 Black Hill Road,	Evening	42	35	-7
Black Hill	Night	38	33	-5
G	Day	66	38	-28
156 Buchanan Road,	Evening	38	36	-2
Buchanan	Night	31	32	1
I	Day	41	44	3
49 Magnetic Drive,	Evening	42	39	-3
Ashtonfield	Night	36	38	2
L	Day	36	33	-3
17 Kilshanny Ave,	Evening	38	33	-5
Ashtonfield	Night	31	43	12
	Day	40	-	-
J 220 Parish Drive, Thornton	Evening	38	-	-
220 I diisii Diive, Illollitoli	Night	32	-	-

Note 1: 1. Periods are as detailed in the Industrial Noise Policy (INP) and are Daytime - 7.00 am to 6.00 pm Monday to Saturday, 8.00 am to 6.00 pm Sunday; Evening - 6.00 pm 10.00 pm; Night - 10.00 pm to 7.00 am pm Monday to Saturday, 10.00 pm to 8.00 am Sunday.

Note 2: Rounded to the nearest whole dB.

5.2.1.3 Coinciding Period Last Year

Table 14 presents the ambient Lago noise levels recorded for the current monitoring period compared to those measured during the coinciding monitoring period last year.

Table 14 LA90 Results Comparison – Coinciding Period Last Year

Monitoring Location	Period ¹	Long term Nig Noise Levels	tht-time LA90	Difference dB ²	
		March 2018	March 2019		
	Day	36	41	5	
D Black Hill School, Black Hill	Evening	40	41	1	
Black Till School, Black Till	Night	38	40	2	
F	Day	44	43	-1	
Lot 684 Black Hill Road,	Evening	39	35	-4	
Black Hill	Night	35	33	-2	
G	Day	39	38	-1	
156 Buchanan Road,	Evening	36	36	0	
Buchanan	Night	33	32	-1	
I	Day	40	44	4	
49 Magnetic Drive,	Evening	39	39	0	
Ashtonfield	Night	42	38	-4	
L	Day	31	33	2	
17 Kilshanny Ave,	Evening	34	33	-1	
Ashtonfield	Night	39	43	4	
.2	Day	37	-	-	
J ³ 220 Parish Drive, Thornton	Evening	38	-	-	
220 Farisii Drive, Hioriitori	Night	30	-	-	

Note 1: Periods are as detailed in the Industrial Noise Policy (INP) and are Daytime - 7.00 am to 6.00 pm Monday to Saturday, 8.00 am to 6.00 pm Sunday; Evening - 6.00 pm 10.00 pm; Night - 10.00 pm to 7.00 am pm Monday to Saturday, 10.00 pm to 8.00 am Sunday.

5.2.2 Ambient La₁₀ Noise Comparison

The long term ambient La10 noise levels collected from each monitoring location are presented graphically in **Figure 4**, **Figure 5** and **Figure 6** for the daytime, evening and night-time respectively.

Note 2: Rounded to the nearest whole dB.

Note 3: Due to a logger error no results are available at location J for the March 2019 quarter, as such a comparison cannot be made.

Figure 4 Long term Daytime La10 Noise Levels

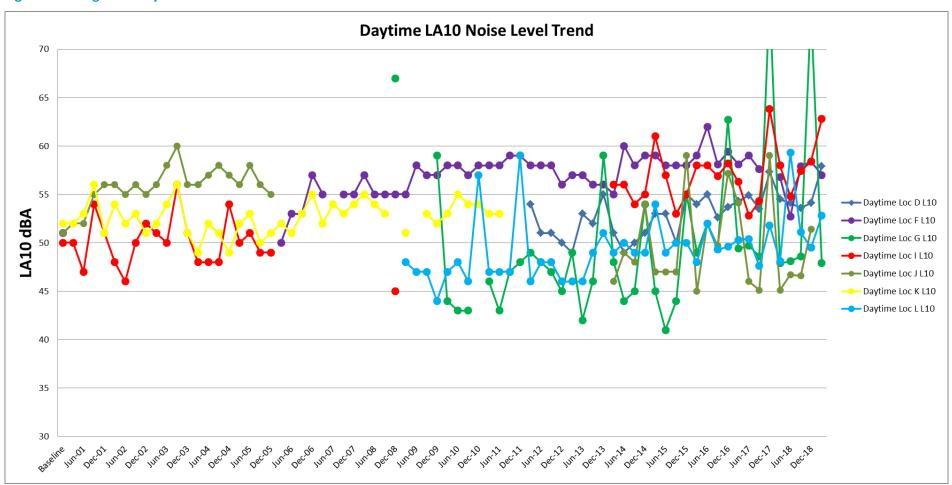




Figure 5 Long term Evening La10 Noise Levels

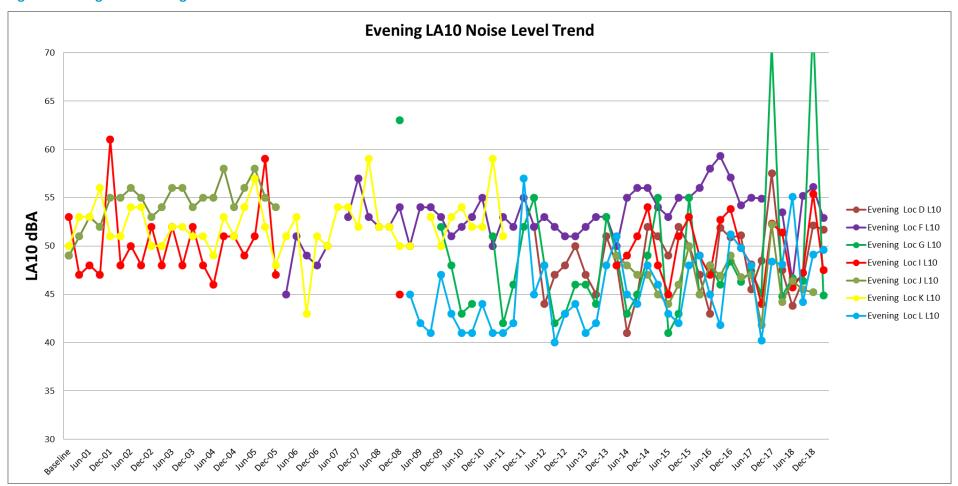
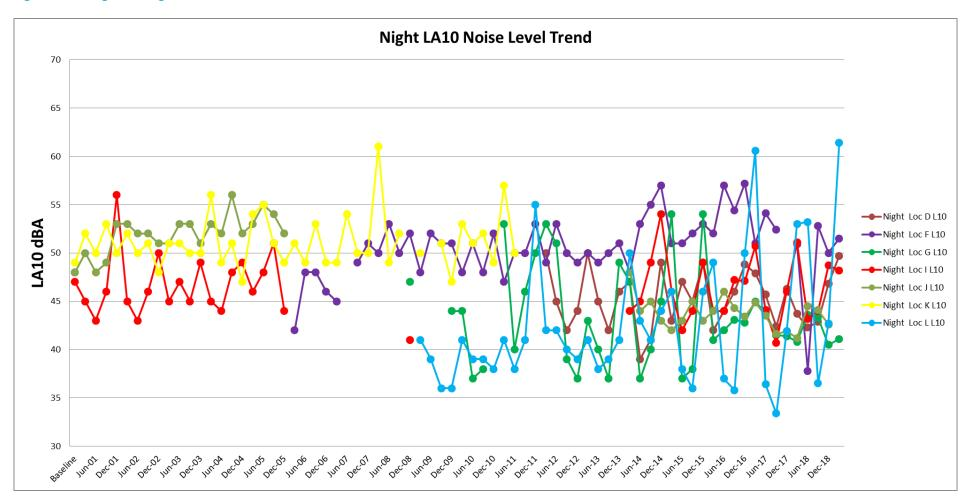




Figure 6 Long term Night-time La10 Noise Levels



5.2.2.1 Baseline

Table 15 presents the ambient LA10 noise levels recorded for the current monitoring period compared to the levels recorded during the baseline monitoring period.

Table 15 LA10 Results Comparison - Baseline

Monitoring Location	Period ¹	Long term Nig Noise Levels	tht-time LA10	Difference dB ³	
		Baseline	March 2019		
	Day	N/A ²	58	N/A	
D Black Hill School, Black Hill	Evening	N/A ²	52	N/A	
Black Hill School, Black Hill	Night	N/A ²	50	N/A	
F	Day	51	57	6	
Lot 684 Black Hill Road,	Evening	49	53	4	
Black Hill	Night	48	52	4	
G	Day	N/A ²	48	N/A	
156 Buchanan Road,	Evening	N/A ²	45	N/A	
Buchanan	Night	N/A ²	41	N/A	
ı	Day	50	63	13	
49 Magnetic Drive,	Evening	53	48	-5	
Ashtonfield	Night	47	48	1	
L	Day	N/A ²	53	N/A	
17 Kilshanny Ave,	Evening	N/A ²	50	N/A	
Ashtonfield	Night	N/A ²	61	N/A	
	Day	51	-	-	
J 220 Parish Drive, Thornton	Evening	49	-	-	
220 Falisti Dilve, Hioffitoli	Night	48	-	-	

Note 1: Periods are as detailed in the Industrial Noise Policy (INP) and are Daytime - 7.00 am to 6.00 pm Monday to Saturday, 8.00 am to 6.00 pm Sunday; Evening - 6.00 pm 10.00 pm; Night - 10.00 pm to 7.00 am pm Monday to Saturday, 10.00 pm to 8.00 am Sunday.

Note 2: No data was available during baseline measurements, no comparisons can be made.

Note 3: Rounded to the nearest whole dB.

5.2.2.2 Previous Quarter

Table 16 presents the ambient La10 noise levels recorded for the current monitoring period compared to those measured during the previous monitoring period.

Table 16 La10 Results Comparison – Previous Quarter

Monitoring Location	Period ¹	Long term Night-time LA10 Noise Levels		Difference dB ²
		December 2018	March 2019	Difference dB ⁻
D Black Hill School, Black Hill	Day	54	58	4
	Evening	52	52	0
	Night	47	50	3
F Lot 684 Black Hill Road, Black Hill	Day	58	57	-1
	Evening	56	53	-3
	Night	50	52	2
G 156 Buchanan Road, Buchanan	Day	74	48	-26
	Evening	73	45	-28
	Night	41	41	0
I 49 Magnetic Drive, Ashtonfield	Day	58	63	5
	Evening	55	48	-7
	Night	49	48	-1
L 17 Kilshanny Ave, Ashtonfield	Day	50	53	3
	Evening	49	50	1
	Night	43	61	18
J 220 Parish Drive, Thornton	Day	51	-	-
	Evening	45	-	-
	Night	43	-	-

Note 1: Periods are as detailed in the Industrial Noise Policy (INP) and are Daytime - 7.00 am to 6.00 pm Monday to Saturday, 8.00 am to 6.00 pm Sunday; Evening - 6.00 pm 10.00 pm; Night - 10.00 pm to 7.00 am pm Monday to Saturday, 10.00 pm to 8.00 am Sunday.

Note 2: Rounded to the nearest whole dB.

5.2.2.3 Coinciding Period Last Year

Table 17 presents the ambient La10 noise levels recorded for the current monitoring period compared to those measured during the coinciding monitoring period last year.

Table 17 La10 Result Comparison – Coinciding Period Last Year

Monitoring Location	Period ¹	Long term Night-time LA10 Noise Levels		Difference dB ²
		March 2018	March 2019	
D Black Hill School, Black Hill	Day	55	58	3
	Evening	48	52	4
	Night	44	50	6
F Lot 684 Black Hill Road, Black Hill	Day	57	57	0
	Evening	54	53	-1
	Night	51	52	1
G	Day	48	48	0
156 Buchanan Road, Buchanan	Evening	45	45	0
	Night	41	41	0
I 49 Magnetic Drive, Ashtonfield	Day	58	63	5
	Evening	51	48	-3
	Night	51	48	-3
L 17 Kilshanny Ave, Ashtonfield	Day	48	53	5
	Evening	48	50	2
	Night	53	61	8
J ³ 220 Parish Drive, Thornton	Day	45	-	-
	Evening	44	-	-
	Night	41	-	-

Note 1: Periods are as detailed in the Industrial Noise Policy (INP) and are Daytime - 7.00 am to 6.00 pm Monday to Saturday, 8.00 am to 6.00 pm Sunday; Evening - 6.00 pm 10.00 pm; Night - 10.00 pm to 7.00 am pm Monday to Saturday, 10.00 pm to 8.00 am Sunday.

Note 2: Rounded to the nearest whole dB.

Note 3: Due to a logger error no results are available at location J for the March 2019 quarter, as such a comparison can not be made.

Donaldson Coal Pty Ltd Donaldson and Abel Coal Mines Quarterly Noise Monitoring Quarter Ending March 2019

5.3 Rail Noise Monitoring

Due to a logger error at Location J no unattended monitoring data was available for the March 2019 monitoring period. The train loading times during the noise monitoring period are presented in **Table 18**.

Table 18 Coal Train Loading Operations Log

Date	Coal Train Loading Time	Period
13/03/19	12:45-16:15	Day
14/03/19	11:45-14:55	Day

Given the results of previous quarterly monitoring periods and that only one train movement occurred during each daytime period, it is considered likely that rail traffic noise was compliant during the March 2019 monitoring period.

6 Conclusion

SLR was engaged by Donaldson Coal Pty Ltd to conduct quarterly noise monitoring surveys for Donaldson Coal Mine and Abel Coal Mine in accordance with the Abel Coal Mine Noise Monitoring Program, dated 12 August 2014.

Donaldson Open Cut Mine has ceased production and all major earthworks on the site have been finalised. Therefore, compliance noise monitoring for the Donaldson Open Cut Mine is no longer required.

Abel mine was placed in Care & Maintenance on 28th April 2016 and there was no operations onsite, excluding that from the Bloomfield CHPP which operates under the Abel Coal Mine project consent conditions.

Operator-attended and unattended noise measurements were conducted for the March 2019 quarter at six focus locations surrounding the mine.

Abel portal operations were not observed to be audible at any locations during the monitoring period. Contributed noise levels from Abel Mine did not exceed noise emission goals (including night-time sleep arousal criteria) and compliance with the Abel Mine *Project Approval* was indicated at all locations.

A comparison of ambient La10 and La90 noise levels recorded during the current monitoring period (March 2019), the baseline monitoring period, the last monitoring period (December 2018), and the coinciding monitoring period from last year (March 2018) has been conducted.

Given the results of previous quarterly monitoring periods, rail noise levels from the Bloomfield Rail Spur were considered to be in compliance with the Abel Mine Project Approval during the noise monitoring period.

APPENDIX A

Acoustic Terminology



1. Sound Level or Noise Level

The terms 'sound' and 'noise' are almost interchangeable, except that 'noise' often refers to unwanted sound.

Sound (or noise) consists of minute fluctuations in atmospheric pressure. The human ear responds to changes in sound pressure over a very wide range with the loudest sound pressure to which the human ear can respond being ten million times greater than the softest. The decibel (abbreviated as dB) scale reduces this ratio to a more manageable size by the use of logarithms.

The symbols SPL, L or LP are commonly used to represent Sound Pressure Level. The symbol LA represents Aweighted Sound Pressure Level. The standard reference unit for Sound Pressure Levels expressed in decibels is 2 x 10^{-5} Pa.

2. 'A' Weighted Sound Pressure Level

The overall level of a sound is usually expressed in terms of dBA, which is measured using a sound level meter with an 'A-weighting' filter. This is an electronic filter having a frequency response corresponding approximately to that of human hearing.

People's hearing is most sensitive to sounds at mid frequencies (500 Hz to 4,000 Hz), and less sensitive at lower and higher frequencies. Different sources having the same dBA level generally sound about equally loud.

A change of 1 dB or 2 dB in the level of a sound is difficult for most people to detect, whilst a 3 dB to 5 dB change corresponds to a small but noticeable change in loudness. A 10 dB change corresponds to an approximate doubling or halving in loudness. The table below lists examples of typical noise levels.

Sound Pressure Level (dBA)	Typical Source	Subjective Evaluation
130	Threshold of pain	Intolerable
120	Heavy rock concert	Extremely
110	Grinding on steel	noisy
100	Loud car horn at 3 m	Very noisy
90	Construction site with pneumatic hammering	
80	Kerbside of busy street	Loud
70	Loud radio or television	
60	Department store	Moderate to
50	General Office	quiet
40	Inside private office	Quiet to
30	Inside bedroom	very quiet
20	Recording studio	Almost silent

Other weightings (eg B, C and D) are less commonly used than A-weighting. Sound Levels measured without any weighting are referred to as 'linear', and the units are expressed as dB(lin) or dB.

3. Sound Power Level

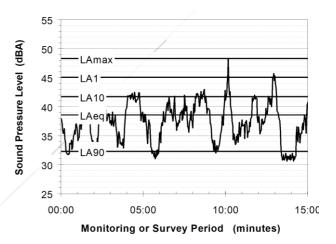
The Sound Power of a source is the rate at which it emits acoustic energy. As with Sound Pressure Levels, Sound Power Levels are expressed in decibel units (dB or dBA), but may be identified by the symbols SWL or LW, or by the reference unit 10^{-12} W.

The relationship between Sound Power and Sound Pressure is similar to the effect of an electric radiator, which is characterised by a power rating but has an effect on the surrounding environment that can be measured in terms of a different parameter, temperature.

4. Statistical Noise Levels

Sounds that vary in level over time, such as road traffic noise and most community noise, are commonly described in terms of the statistical exceedance levels LAN, where LAN is the Aweighted sound pressure level exceeded for N% of a given measurement period. For example, the LA1 is the noise level exceeded for 1% of the time, LA10 the noise exceeded for 10% of the time, and so on.

The following figure presents a hypothetical 15 minute noise survey, illustrating various common statistical indices of interest.



Of particular relevance, are:

LA1 The noise level exceeded for 1% of the 15 minute interval.

LA10 The noise level exceeded for 10% of the 15 minute interval. This is commonly referred to as the average maximum noise level.

LA90 The noise level exceeded for 90% of the sample period. This noise level is described as the average minimum background sound level (in the absence of the source under consideration), or simply the background level.

LAeq The A-weighted equivalent noise level (basically, the average noise level). It is defined as the steady sound level that contains the same amount of acoustical energy as the corresponding time-varying sound.

5. Frequency Analysis

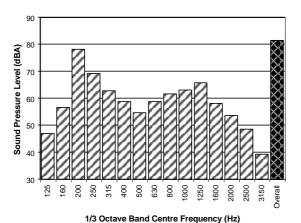
Frequency analysis is the process used to examine the tones (or frequency components) which make up the overall noise or vibration signal.

The units for frequency are Hertz (Hz), which represent the number of cycles per second.

Frequency analysis can be in:

- Octave bands (where the centre frequency and width of each band is double the previous band)
- 1/3 octave bands (three bands in each octave band)
- Narrow band (where the spectrum is divided into 400 or more bands of equal width)

The following figure shows a 1/3 octave band frequency analysis where the noise is dominated by the 200 Hz band. Note that the indicated level of each individual band is less than the overall level, which is the logarithmic sum of the bands.



6. Annoying Noise (Special Audible Characteristics)

A louder noise will generally be more annoying to nearby receivers than a quieter one. However, noise is often also found to be more annoying and result in larger impacts where the following characteristics are apparent:

- Tonality tonal noise contains one or more prominent tones (ie differences in distinct frequency components between adjoining octave or 1/3 octave bands), and is normally regarded as more annoying than 'broad band' noise.
- Impulsiveness an impulsive noise is characterised by one or more short sharp peaks in the time domain, such as occurs during hammering.
- Intermittency intermittent noise varies in level with the change in level being clearly audible. An example would include mechanical plant cycling on and off.
- Low Frequency Noise low frequency noise contains significant energy in the lower frequency bands, which are typically taken to be in the 10 to 160 Hz region.

7. Vibration

Vibration may be defined as cyclic or transient motion. This motion can be measured in terms of its displacement, velocity or acceleration. Most assessments of human response to vibration or the risk of damage to buildings use measurements of vibration velocity. These may be expressed in terms of 'peak' velocity or 'rms' velocity.

The former is the maximum instantaneous velocity, without any averaging, and is sometimes referred to as 'peak particle velocity', or PPV. The latter incorporates 'root mean squared' averaging over some defined time period.

Vibration measurements may be carried out in a single axis or alternatively as triaxial measurements (ie vertical, longitudinal and transverse).

The common units for velocity are millimetres per second (mm/s). As with noise, decibel units can also be used, in which case the reference level should always be stated. A vibration level V, expressed in mm/s can be converted to decibels by the formula 20 log (V/Vo), where Vo is the reference level (10^{-9} m/s). Care is required in this regard, as other reference levels may be used.

8. Human Perception of Vibration

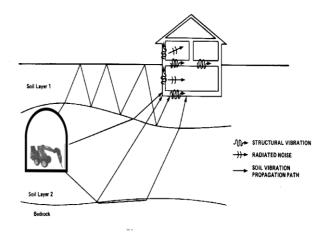
People are able to 'feel' vibration at levels lower than those required to cause even superficial damage to the most susceptible classes of building (even though they may not be disturbed by the motion). An individual's perception of motion or response to vibration depends very strongly on previous experience and expectations, and on other connotations associated with the perceived source of the vibration. For example, the vibration that a person responds to as 'normal' in a car, bus or train is considerably higher than what is perceived as 'normal' in a shop, office or dwelling.

9. Ground-borne Noise, Structure-borne Noise and Regenerated Noise

Noise that propagates through a structure as vibration and is radiated by vibrating wall and floor surfaces is termed 'structure-borne noise', 'ground-borne noise' or 'regenerated noise'. This noise originates as vibration and propagates between the source and receiver through the ground and/or building structural elements, rather than through the air.

Typical sources of ground-borne or structure-borne noise include tunnelling works, underground railways, excavation plant (eg rockbreakers), and building services plant (eg fans, compressors and generators).

The following figure presents an example of the various paths by which vibration and ground-borne noise may be transmitted between a source and receiver for construction activities occurring within a tunnel.



The term 'regenerated noise' is also used in other instances where energy is converted to noise away from the primary source. One example would be a fan blowing air through a discharge grill. The fan is the energy source and primary noise source. Additional noise may be created by the aerodynamic effect of the discharge grill in the airstream. This secondary noise is referred to as regenerated noise.

APPENDIX B

Calibration Certificates



CERTIFICATE OF CALIBRATION

CERTIFICATE No.: SLM 23293 & FILT 4792

Equipment Description: Sound & Vibration Analyser

Manufacturer:

B&K

Model No:

2250

Serial No:

3003389

Microphone Type:

4950

Serial No:

2913816

Preamplifier Type:

ZC0032

Serial No:

20519

Filter Type:

1/3 Octave

Serial No:

3003389

Comments:

All tests passed for class 1.

(See over for details)

Owner:

SLR Consulting Australia Pty Ltd

Level 2, 2 Lincoln Street

Lane Cove, NSW 2066

Ambient Pressure:

990 hPa ±1.5 hPa

Temperature:

25 °C ±2° C Relative Humidity: 29% ±5%

Date of Calibration:

06/08/2018 Issue Date:

07/08/2018

Acu-Vib Test Procedure: AVP10 (SLM) & AVP06 (Filters)

CHECKED BY: //

AUTHORISED SIGNATURE:

Accredited for compliance with ISO/IEC 17025 - Calibration The results of the tests, calibration and/or measurements included in this document are traceable to Australian/national standards.



Accredited Lab. No. 9262 Acoustic and Vibration Measurements



HEAD OFFICE

Unit 14, 22 Hudson Ave. Castle Hill NSW 2154 Tel: (02) 96808133 Fax: (02)96808233 Mobile: 0413 809806

web site: www.acu-vib.com.au

Page 1 of 2 AVCERT10 Rev. 1.3 15.05.18 CERTIFICATE No.: SLM 23293 & FILT 4792

The performance characteristics listed below were tested. The tests are based on the relevant clauses of IEC 61672-3:2013

Tests Performed:	Clause	Result
Absolute Calibration	10	Pass
Acoustical Frequency Weighting	12	Pass
Self Generated Noise	11.1	Entered
Electrical Noise	11.2	Entered
Long Term Stability	15	Pass
Electrical Frequency Weightings	13	Pass
Frequency and Time Weightings	14	Pass
Reference Level Linearity	16	Pass
Range Level Linearity	17	NA
Toneburst	18	Pass
Peak C Sound Level	19	Pass
Overload Indicator	20	Pass
High Level Stability	21	Pass

Statement of Compliance: The sound level meter submitted for testing has successfully completed the class 1 periodic tests of IEC 61672-3:2013, for the environmental conditions under which the tests were performed. As public evidence was available, from an independent organization responsible for approving the results of pattern evaluation tests performed in accordance with IEC 61672-2:2013, to demonstrate that the model of sound level meter fully conformed to the requirements in IEC 61672-1:2013, the sound level meter submitted for testing conforms to the class 1 requirements of IEC61672-1:2013. A full technical report is available if required.

This Sound Level Meter included an Octave Filter Set. Tests were based on IEC 1260: 1995 and AS/NZS 4476 - 1997 and were conducted to test the following performance characteristics:

1. Relative attenuation

clause 5.3

Checked by:

Accredited for compliance with ISO/IEC 17025 - Calibration
The results of the tests, calibration and/or measurements included in

this document are traceable to Australian/national standards.



Accredited Lab. No. 9262
Acoustic and Vibration
Measurements



HEAD OFFICE

Unit 14, 22 Hudson Ave. Castle Hill NSW 2154 Tel: (02) 96808133 Fax: (02) 96808233 Mobile: 0413 809806 web site: www.acu-vib.com.au



Acoustic Level 7 Building 2 423 Pennant Hills Rd Pennant Hills NSW AUSTRALIA 2120 Ph: +61 2 9484 0800 A.B.N. 65 160 399 119 Labs Pty Ltd | www.acousticresearch.com.au

Sound Level Meter AS 1259.1:1990 - AS 1259.2:1990

Calibration Certificate

Calibration Number C17235

SLR Consulting Australia Pty Ltd Client Details

> 2 Lincoln Street Lane Cove NSW 2066

ARL EL-316 **Equipment Tested/ Model Number:**

> **Instrument Serial Number:** 16-207-050 Microphone Serial Number: 318219 Pre-amplifier Serial Number: 27911

> > **Atmospheric Conditions**

Ambient Temperature: 22.4°C Relative Humidity: 36.6% 100.02kPa **Barometric Pressure:**

Vicky Jaiswal Secondary Check: Riley Cooper Calibration Technician: Report Issue Date: 31/05/2017 30/05/2017 **Calibration Date:**

> Ken Williams **Approved Signatory:**

Clause and Characteristic Tested	Result	Clause and Characteristic Tested	Result
10.2.2: Absolute sensitivity	Pass	10.3.4: Inherent system noise level	Pass
10.2.3: Frequency weighting	Pass	10.4.2: Time weighting characteristic F and S	Pass
10.3.2: Overload indications	Pass	10.4.3: Time weighting characteristic I	Pass
10.3.3: Accuracy of level range control	Pass	10.4.5: R.M.S performance	Pass
8.9: Detector-indicator linearity	Pass	9.3.2: Time averaging	Pass
8.10: Differential level linearity	Pass	9.3.5: Overload indication	Pass

Least Uncertainties of Measurement -

Environmental Conditions Acoustic Tests ±0.05°C 31.5 Hz to 8kHz ±0.12dB Temperature Relative Humidity ±0.46% 12.5kHz $\pm 0.18dB$ 16kHz ±0.31dB Barometric Pressure $\pm 0.017 Pa$ Electrical Tests 31.5 Hz to 20 kHz ±0.12dB

All uncertainties are derived at the 95% confidence level with a coverage factor of 2.

The sound level meter under test has been shown to conform to the type 1 requirements for periodic testing as described in AS 1259.1:1990 and AS 1259.2:1990 for the tests stated above.



This calibration certificate is to be read in conjunction with the calibration test report.

Acoustic Research Labs Pty Ltd is NATA Accredited Laboratory Number 14172. Accredited for compliance with ISO/IEC 17025.

The results of the tests, calibrations and/or measurements included in this document are traceable to Australian/National standards.



Acoustic Research Labs Pty Ltd

Level 7 Building 2 423 Pennant Hills Rd
Pennant Hills NSW AUSTRALIA 2120
Ph: +61 2 9484 0800 A.B.N. 65 160 399 119
www.acousticresearch.com.au

Sound Level Meter AS 1259.1:1990 - AS 1259.2:1990

Calibration Certificate

Calibration Number C17217

SLR Consulting Australia Pty Ltd **Client Details**

> 2 Lincoln Street Lane Cove NSW 2066

Equipment Tested/ Model Number: ARL EL-316

> **Instrument Serial Number:** 16-203-525 322080 Microphone Serial Number: 27089 Pre-amplifier Serial Number:

> > **Atmospheric Conditions**

Ambient Temperature: 24.9°C Relative Humidity: 46.4% Barometric Pressure: 100.27kPa

Vicky Jaiswal Secondary Check: Riley Cooper Calibration Technician: Report Issue Date: 13/06/2017 Calibration Date: 09/06/2017

Approved Signatory:

Ken Williams

Clause and Characteristic Tested	Result	Clause and Characteristic Tested	Result
10.2.2: Absolute sensitivity	Pass	10.3.4: Inherent system noise level	Pass
10.2.3: Frequency weighting	Pass	10.4.2: Time weighting characteristic F and S	Pass
10.3.2: Overload indications	Pass	10.4.3: Time weighting characteristic I	Pass
10.3.3: Accuracy of level range control	Pass	10.4.5: R.M.S performance	Pass
8.9: Detector-indicator linearity	Pass	9.3.2: Time averaging	Pass
8.10: Differential level linearity	Pass	9.3.5: Overload indication	Pass

Least Uncertainties of Measurement -

Environmental Conditions Acoustic Tests ±0.05°C Temperature 31.5 Hz to 8kHz ±0 16dB Relative Humidity ±0.46% 12.5kHz $\pm 0.2dB$ ±0.017Pa 16kHz ±0.29dB Barometric Pressure

Electrical Tests 31.5 Hz to 20 kHz $\pm 0.12dB$

All uncertainties are derived at the 95% confidence level with a coverage factor of 2.

The sound level meter under test has been shown to conform to the type 1 requirements for periodic testing as described in AS 1259.1:1990 and AS 1259.2:1990 for the tests stated above.



This calibration certificate is to be read in conjunction with the calibration test report.

Acoustic Research Labs Pty Ltd is NATA Accredited Laboratory Number 14172. Accredited for compliance with ISO/IEC 17025.

The results of the tests, calibrations and/or measurements included in this document are traceable to Australian/National standards.



Level 7 Building 2 423 Pennant Hills Rd Pennant Hills NSW AUSTRALIA 2120 Ph: +61 2 9484 0800 A.B.N. 65 160 399 119 abs Pty Ltd | www.acousticresearch.com.au

Sound Level Meter AS 1259.1:1990 - AS 1259.2:1990

Calibration Certificate

Calibration Number C18314

Client Details

SLR Consulting

Suite 2, 2 Domville Avenue

Hawthorn VIC 3122

Equipment Tested/ Model Number:

ARL EL-316

Instrument Serial Number:

16-203-508

Microphone Serial Number:

319092

Pre-amplifier Serial Number:

27474

Atmospheric Conditions

Ambient Temperature: 21.7°C

Relative Humidity: 43.3% **Barometric Pressure:**

99.36kPa

Calibration Technician:

Lucky Jaiswal

Secondary Check:

Lewis Boorman

Ken Williams

Calibration Date: 14 Jun 2018 Report Issue Date:

14 Jun 2018

Approved Signatory:

Clause and Characteristic Tested	Result	Clause and Characteristic Tested	Result
10.2.2: Absolute sensitivity	Pass	10.3.4: Inherent system noise level	Pass
10.2.3: Frequency weighting	Pass	10.4.2: Time weighting characteristic F and S	Pass
10.3.2: Overload indications	Pass	10.4.3: Time weighting characteristic I	Pass
10.3.3: Accuracy of level range control	Pass	10.4.5: R.M.S performance	Pass .
8.9: Detector-indicator linearity	Pass	9.3.2: Time averaging	Pass
8.10: Differential level linearity	Pass	9.3.5: Overload indication	Pass

Least Uncertainties of Measurement -

Acoustic Tests

16kHz

31.5 Hz to 8kHz 12.5kHz

 $\pm 0.15dB$ $\pm 0.21dB$ $\pm 0.29dB$

Environmental Conditions Temperature Relative Humidity Barometric Pressure

±0.3°C $\pm 2.5\%$ $\pm 0.017 Pa$

Electrical Tests 31.5 Hz to 20 kHz

±0.12dB

All uncertainties are derived at the 95% confidence level with a coverage factor of 2.

The sound level meter under test has been shown to conform to the type 1 requirements for periodic testing as described in AS 1259.1:1990 and AS 1259.2:1990 for the tests stated above.



This calibration certificate is to be read in conjunction with the calibration test report.

Acoustic Research Labs Pty Ltd is NATA Accredited Laboratory Number 14172. Accredited for compliance with ISO/IEC 17025 - calibration.

The results of the tests, calibrations and/or measurements included in this document are traceable to Australian/National standards.



Acoustic Level 7 Building 2 423 Pennant Hills Rd Pennant Hills NSW AUSTRALIA 2120 Ph: +61 2 9484 0800 A.B.N. 65 160 399 119 Labs Pty Ltd | www.acousticresearch.com.au

Sound Level Meter AS 1259.1:1990 - AS 1259.2:1990

Calibration Certificate

Calibration Number C17277

Client Details **SLR** Consulting

> Suite 2, 2 Domville Avenue Hawthorn VIC 3122

ARL EL-316 **Equipment Tested/ Model Number:**

Instrument Serial Number: 16-203-505 Microphone Serial Number: 318370 Pre-amplifier Serial Number: 26962

Atmospheric Conditions

24.9°C **Ambient Temperature:** 44.3% Relative Humidity: **Barometric Pressure:** 100.78kPa

Calibration Technician:

Vicky Jaiswal

Secondary Check:

Riley Cooper

Calibration Date:

14/06/2017

Report Issue Date:

15/06/2017

Approved Signatory:

Ken Williams

Clause and Characteristic Tested	Result	Clause and Characteristic Tested	Result	
10.2.2: Absolute sensitivity	Pass	10.3.4: Inherent system noise level	Pass	
10.2.3: Frequency weighting	Pass	10.4.2: Time weighting characteristic F and S	Pass	
10.3.2: Overload indications	Pass	10.4.3: Time weighting characteristic I	Pass	
10.3.3: Accuracy of level range control	Pass	10.4.5: R.M.S performance	Pass	
8.9: Detector-indicator linearity	Pass	9.3.2: Time averaging	Pass	
8.10: Differential level linearity	Pass	9.3.5: Overload indication	Pass	

Least Uncertainties of Measurement -

Acoustic Tests **Environmental Conditions**

31.5 Hz to 8kHz $\pm 0.16dB$ Temperature ±0.05°C 12.5kHz Relative Humidity $\pm 0.46\%$ $\pm 0.2dB$ ±0.017Pa 16kHz ±0.29dB Barometric Pressure

Electrical Tests

31.5 Hz to 20 kHz

All uncertainties are derived at the 95% confidence level with a coverage factor of 2.

The sound level meter under test has been shown to conform to the type 1 requirements for periodic testing as described in AS 1259.1:1990 and AS 1259.2:1990 for the tests stated above.



This calibration certificate is to be read in conjunction with the calibration test report.

Acoustic Research Labs Pty Ltd is NATA Accredited Laboratory Number 14172. Accredited for compliance with ISO/IEC 17025.

The results of the tests, calibrations and/or measurements included in this document are traceable to Australian/National standards.



Acoustic | Level 7 Building 2 423 Pennant Hills Rd Pennant Hills NSW AUSTRALIA 2120 abs Pty Ltd | www.acousticresearch.com.au

Sound Level Meter AS 1259.1:1990 - AS 1259.2:1990

Calibration Certificate

Calibration Number C18311

Client Details

SLR Consulting

Suite 2, 2 Domville Avenue

Hawthorn VIC 3122

Equipment Tested/ Model Number:

ARL EL-316

Instrument Serial Number:

16-103-494

Microphone Serial Number:

317150

Pre-amplifier Serial Number:

28022

Atmospheric Conditions

Ambient Temperature: 22.5°C

Relative Humidity: 42.4% **Barometric Pressure:**

99.31kPa

Calibration Technician:

Lucky Jaiswal

Secondary Check:

Lewis Boorman

Calibration Date:

14 Jun 2018

Report Issue Date:

14 Jun 2018

Approved Signatory:

Ken Williams

Clause and Characteristic Tested	Result	Clause and Characteristic Tested	Result
10.2.2: Absolute sensitivity	Pass	10.3.4: Inherent system noise level	Pass
10.2.3: Frequency weighting	Pass	10.4.2: Time weighting characteristic F and S	Pass
10.3.2: Overload indications	Pass	10.4.3: Time weighting characteristic I	Pass
10.3.3: Accuracy of level range control	Pass	10.4.5: R.M.S performance	Pass
8.9: Detector-indicator linearity	Pass	9.3.2: Time averaging	Pass
8.10: Differential level linearity	Pass	9.3.5: Overload indication	Pass

Least Uncertainties of Measurement -

Acoustic Tests

31.5 Hz to 8kHz 12.5kHz

 $\pm 0.15dB$ $\pm 0.21dB$ $\pm 0.29dB$

Environmental Conditions Temperature Relative Humidity Barometric Pressure

±0.3°C $\pm 2.5\%$ $\pm 0.017 Pa$

16kHz Electrical Tests

31.5 Hz to 20 kHz

±0.12dB

All uncertainties are derived at the 95% confidence level with a coverage factor of 2.

The sound level meter under test has been shown to conform to the type 1 requirements for periodic testing as described in AS 1259.1:1990 and AS 1259.2:1990 for the tests stated above.



This calibration certificate is to be read in conjunction with the calibration test report.

Acoustic Research Labs Pty Ltd is NATA Accredited Laboratory Number 14172. Accredited for compliance with ISO/IEC 17025 - calibration.

The results of the tests, calibrations and/or measurements included in this document are traceable to Australian/National standards.

CERTIFICATE OF Calibration

CERTIFICATE No.: SLM 23294 & FILT 4793

Equipment Description: Sound & Vibration Analyser

Manufacturer:

Svantek

Model No:

Svan-957

Serial No:

27522

Microphone Type:

7052E

Serial No:

62914

Preamplifier Type:

SV12L

Serial No:

49862

Filter Type:

1/1 Octave

Serial No:

27522

Comments:

All tests passed for class 1.

(See over for details)

Owner:

SLR Consulting Australia Pty Ltd

Level 2, 2 Lincoln Street Lane Cove, NSW 2066

Ambient Pressure:

996 hPa ±1.5 hPa

Temperature:

23

°C ±2° C Relative Humidity: 27% ±5%

Date of Calibration:

07/08/2018

Issue Date:

07/08/2018

Acu-Vib Test Procedure: AVP10 (SLM) & AVP06 (Filters)

CHECKED BY: 14.

AUTHORISED SIGNATURE:

Accredited for compliance with ISO/IEC 17025 - Calibration The results of the tests, calibration and/or measurements included in this document are traceable to Australian/national standards.



Accredited Lab. No. 9262 Acoustic and Vibration Measurements



HEAD OFFICE

Unit 14, 22 Hudson Ave. Castle Hill NSW 2154 Tel: (02) 96808133 Fax: (02)96808233 Mobile: 0413 809806 web site: www.acu-vib.com.au

Page 1 of 2 AVCERT10 Rev. 1.3 15.05.18

CERTIFICATE No.: SLM 23294 & FILT 4793

The performance characteristics listed below were tested. The tests are based on the relevant clauses of IEC 61672-3:2013

Tests Performed:	Clause	Result
Absolute Calibration	10	
Acoustical Frequency Weighting		Pass
Solf Comment 127	12	Pass
Self Generated Noise	11.1	Entered
Electrical Noise	11.2	Entered
Long Term Stability	15	Pass
Electrical Frequency Weightings	13	Pass
Frequency and Time Weightings	14	Pass
Reference Level Linearity	16	Pass
Range Level Linearity	17	Pass
Toneburst	18	Pass
Peak C Sound Level	19	Pass
Overload Indicator	20	Pass
High Level Stability	21	Pass

Statement of Compliance: The sound level meter submitted for testing has successfully completed the class 1 periodic tests of IEC 61672-3:2013, for the environmental conditions under which the tests were performed. As public evidence was available, from an independent organization responsible for approving the results of pattern evaluation tests performed in accordance with IEC 61672-2:2013, to demonstrate that the model of sound level meter fully conformed to the requirements in IEC 61672-1:2013, the sound level meter submitted for testing conforms to the class 1 requirements of IEC61672-1:2013.

A full technical report is available if required.

This Sound Level Meter included an Octave Filter Set. Tests were based on IEC 1260: 1995 and AS/NZS 4476 - 1997 and were conducted to test the following performance characteristics:

1. Relative attenuation

clause 5.3

Date of Calibration: 07/08/2018 Issue Date: 07/08/2018

Checked by:

Accredited for compliance with ISO/IEC 17025 - Calibration
The results of the tests, calibration and/or measurements included in
this document are traceable to Australian/national standards.



Accredited Lab. No. 9262 Acoustic and Vibration Measurements



HEAD OFFICE

Unit 14, 22 Hudson Ave. Castle Hill NSW 2154 Tel: (02) 96808133 Fax: (02)96808233 Mobile: 0413 809806 web site: www.acu-vib.com.au

APPENDIX C

Noise Monitoring Locations







10 KINGS ROAD NEW LAMBTON NEW SOUTH WALES 2305 AUSTRALIA T: 61 2 4037 3200 F: 61 2 4037 3201

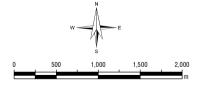
The content contained within this document may be based on third party data. SLR Consulting Australia Pty Ltd does not guarantee the accuracy of such information.

Project No.:	630.01053.01200
Date:	11/01/2018
Orawn by:	NT
Scale:	1:45,000
Sheet Size:	A4
Projection:	GDA 1994 MGA Zone 56

LEGEND



Noise Monitoring Locations



Donaldson Coal

Noise Monitoring

Noise Monitoring Locations

APPENDIX B

APPENDIX D

-40

00:00

Statistical Ambient Noise Levels

Statistical Ambient Noise Levels

Location D - Wednesday, 13 March 2019 Excluded Data Outside Meter's Operating Range - L1 L10 L90 Leq Relative Humidity Rain >= 0.5mm - - Mean Wind Speed (1.5m) 90 30 85 25 20 75 15 70 10 Sound Pressure Level (dBA) Relative Humidity (%) 97 99 99 99 Wind Speed (m/s) Temperature (Deg C) 5 0 5 1 5 5 40 -20 35 -25 30 -30 25 -35

Statistical Ambient Noise Levels

12:00

Time of Day (End of Sample Interval)

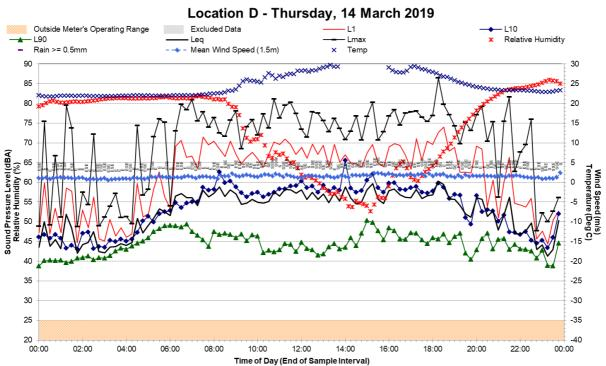
14:00

16:00

18:00

20:00

22:00



20

00:00

02:00

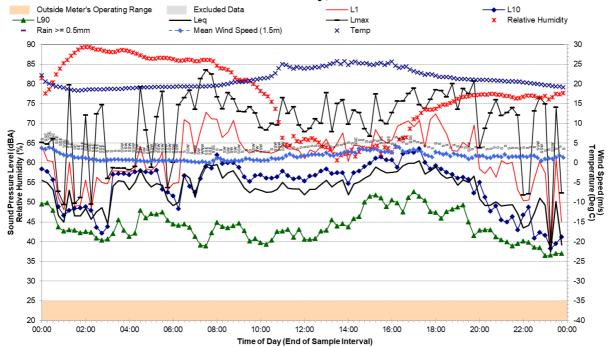
04:00

06:00

08:00

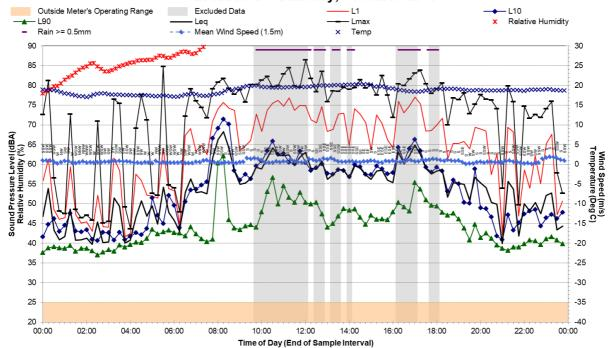
10:00

Location D - Friday, 15 March 2019

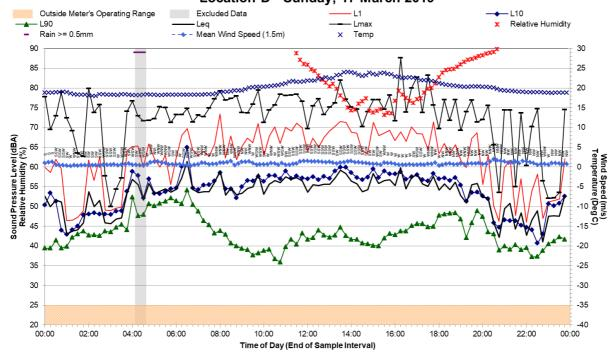


Statistical Ambient Noise Levels

Location D - Saturday, 16 March 2019

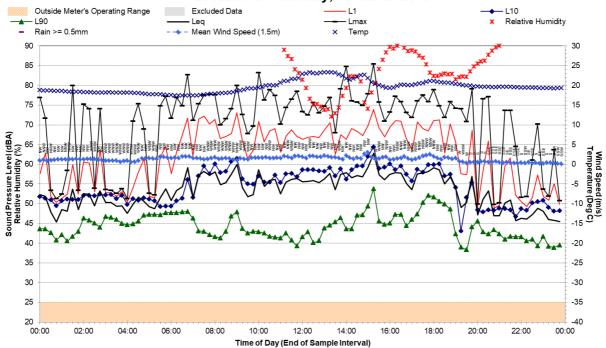


Location D - Sunday, 17 March 2019

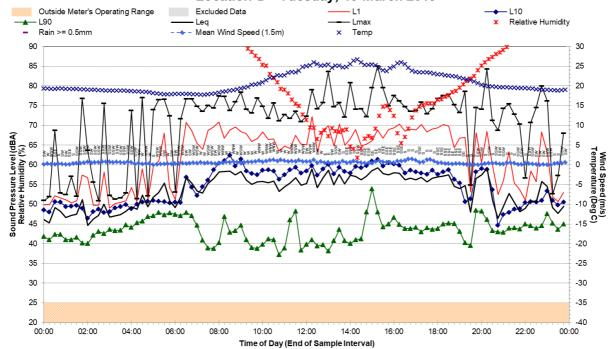


Statistical Ambient Noise Levels

Location D - Monday, 18 March 2019

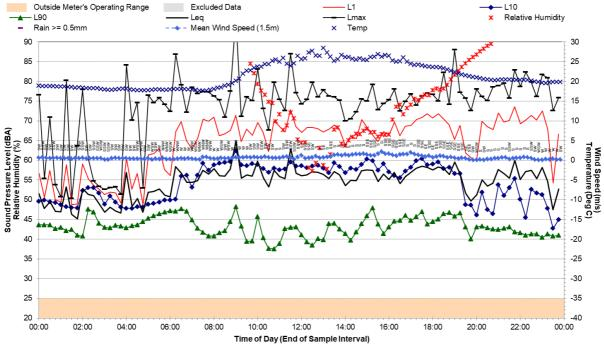


Location D - Tuesday, 19 March 2019

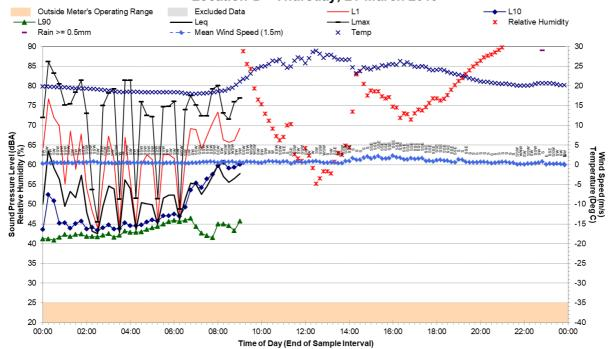


Statistical Ambient Noise Levels

Location D - Wednesday, 20 March 2019 Excluded Data — L1

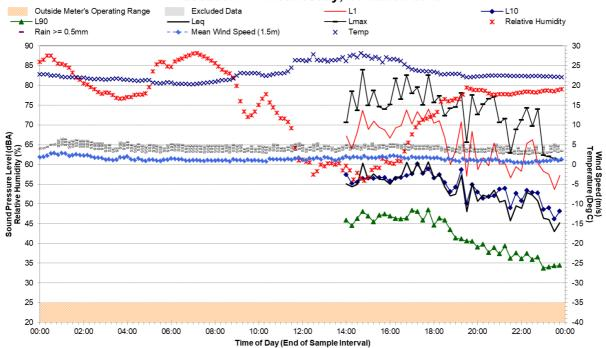


Location D - Thursday, 21 March 2019

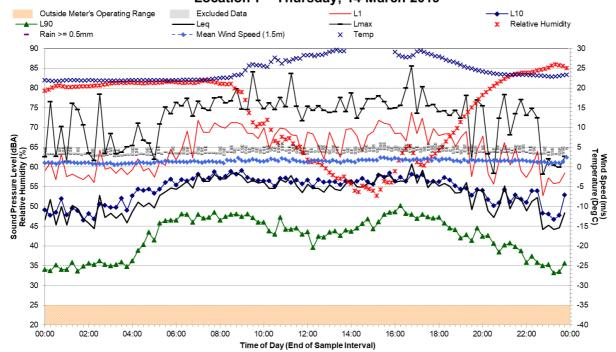


Statistical Ambient Noise Levels

Location F - Wednesday, 13 March 2019

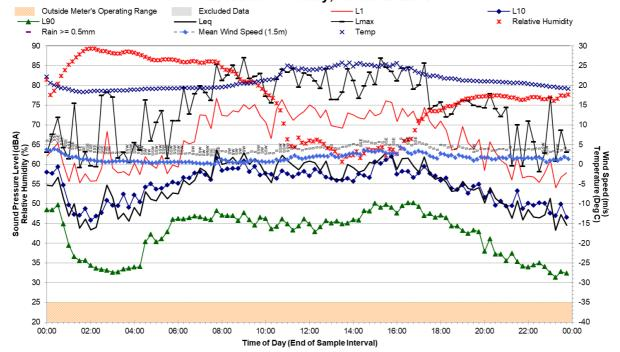


Location F - Thursday, 14 March 2019

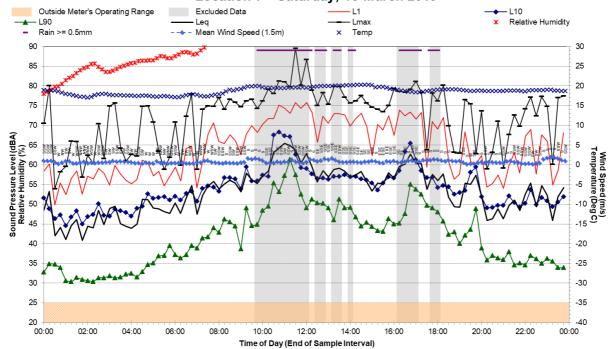


Statistical Ambient Noise Levels

Location F - Friday, 15 March 2019

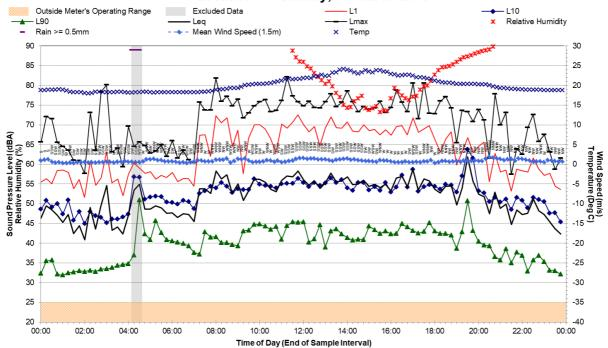


Location F - Saturday, 16 March 2019

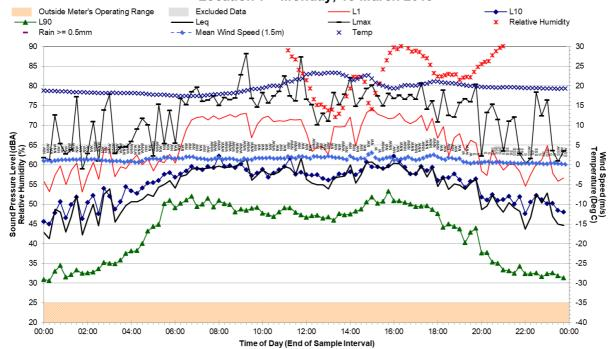


Statistical Ambient Noise Levels

Location F - Sunday, 17 March 2019

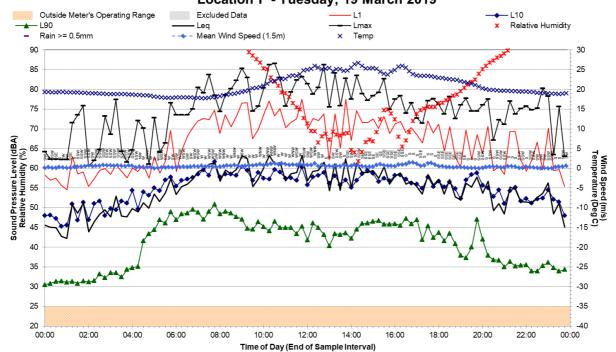


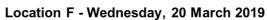
Location F - Monday, 18 March 2019

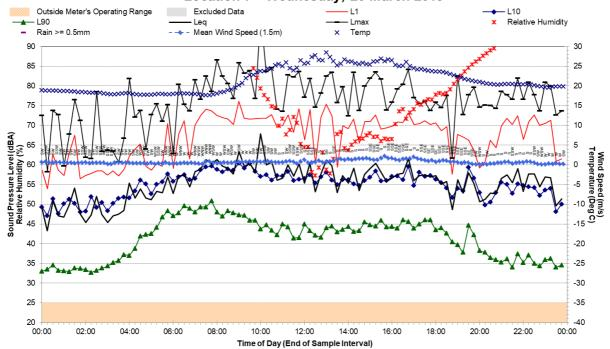


Statistical Ambient Noise Levels

Location F - Tuesday, 19 March 2019

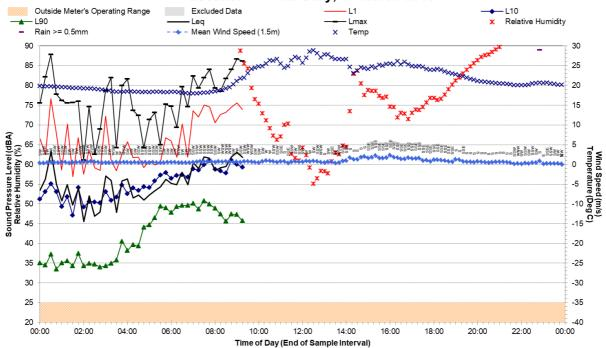




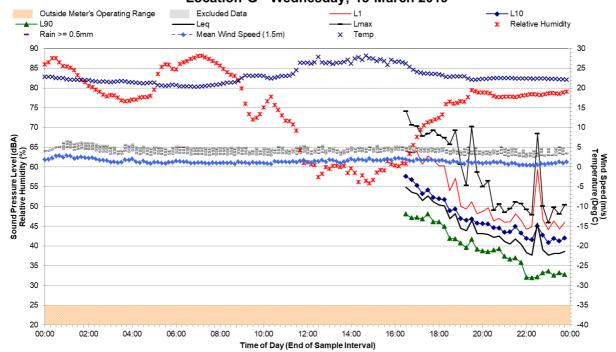


Statistical Ambient Noise Levels

Location F - Thursday, 21 March 2019



Location G - Wednesday, 13 March 2019



Statistical Ambient Noise Levels Location G - Thursday, 14 March 2019

Excluded Data – L1 Outside Meter's Operating Range L10 L90 Relative Humidity Leq Lmax Rain >= 0.5mm Mean Wind Speed (1.5m) 90 30 85 25 80 20 15 75 70 10 Sound Pressure Level (dBA) Relative Humidity (%) 9 9 9 99 40 -20



-25

-30

-35

-40

00:00

35 30

25

20

00:00

02:00

04:00

06:00

08:00

10:00

12:00

Time of Day (End of Sample Interval)

14:00

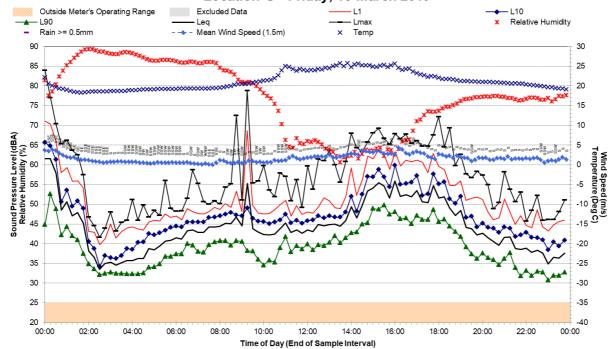
16:00

18:00

20:00

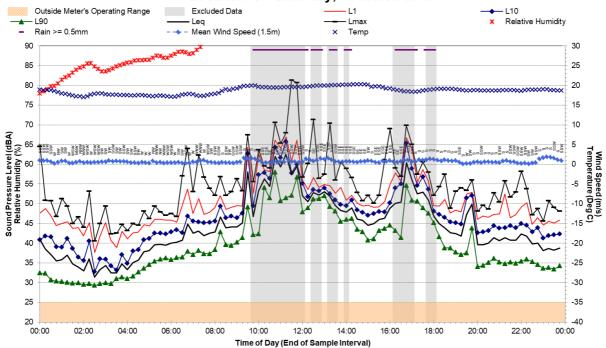
22:00

Location G - Friday, 15 March 2019

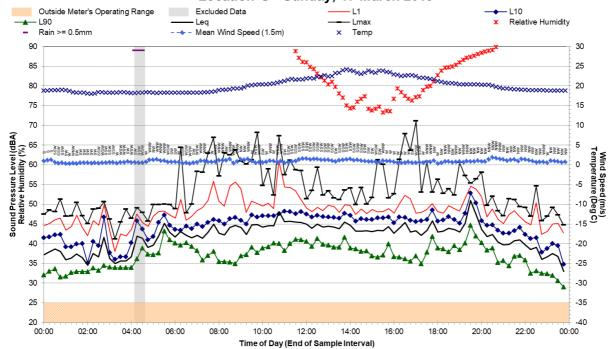


Statistical Ambient Noise Levels

Location G - Saturday, 16 March 2019

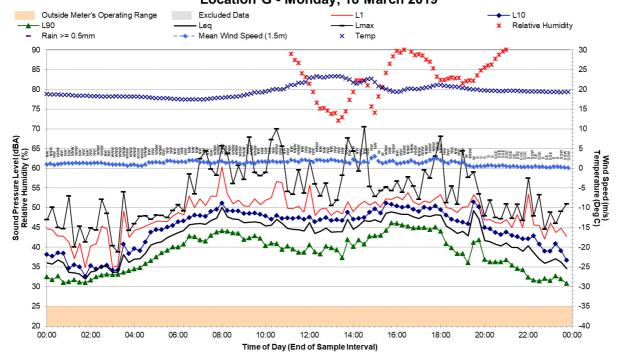


Location G - Sunday, 17 March 2019

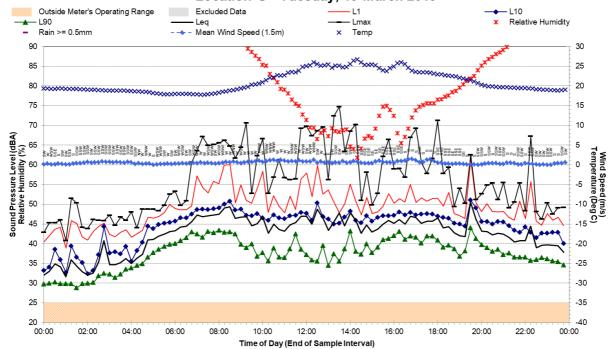


Statistical Ambient Noise Levels

Location G - Monday, 18 March 2019



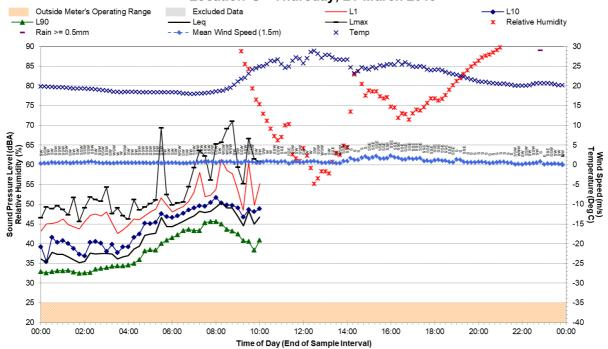
Location G - Tuesday, 19 March 2019



Statistical Ambient Noise Levels

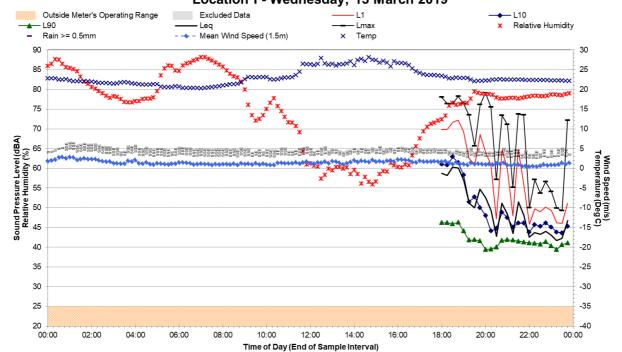
Location G - Wednesday, 20 March 2019 Excluded Data — L1 Outside Meter's Operating Range L10 L90 Relative Humidity Leq Lmax Rain >= 0.5mm Mean Wind Speed (1.5m) 90 30 85 25 20 80 75 15 70 10 Sound Pressure Level (dBA) Relative Humidity (%) 9 9 9 99 ANAMA ANG SANA ANG SA Wind Speed (m/s) Temperature (Deg C -20 40 35 -25 30 -30 25 -35 20 -40 00:00 02:00 04:00 06:00 08:00 10:00 12:00 14:00 16:00 18:00 20:00 22:00 00:00 Time of Day (End of Sample Interval)

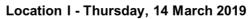
Location G - Thursday, 21 March 2019

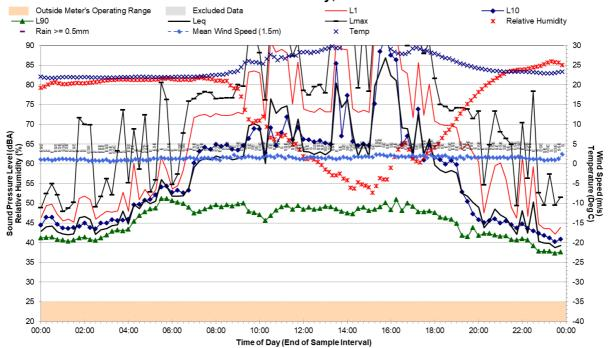


Statistical Ambient Noise Levels

Location I - Wednesday, 13 March 2019

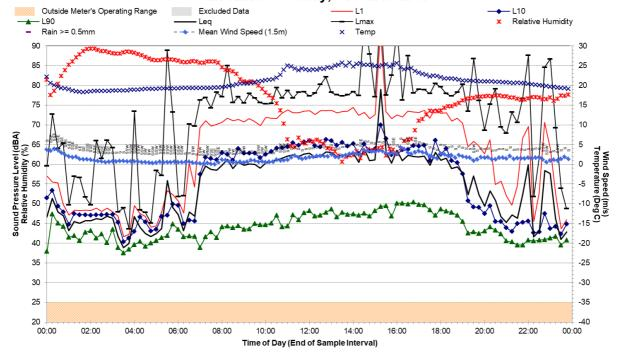




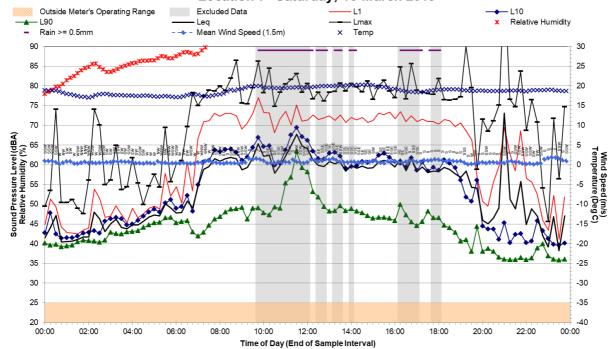


Statistical Ambient Noise Levels

Location I - Friday, 15 March 2019

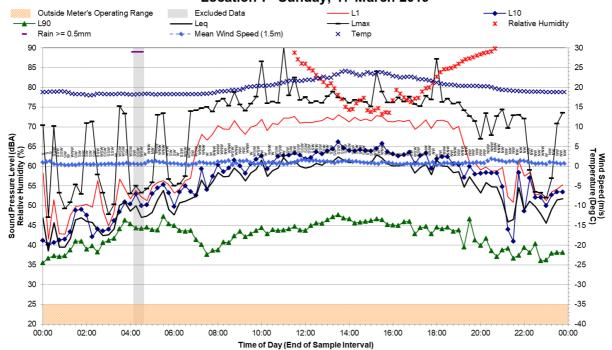


Location I - Saturday, 16 March 2019

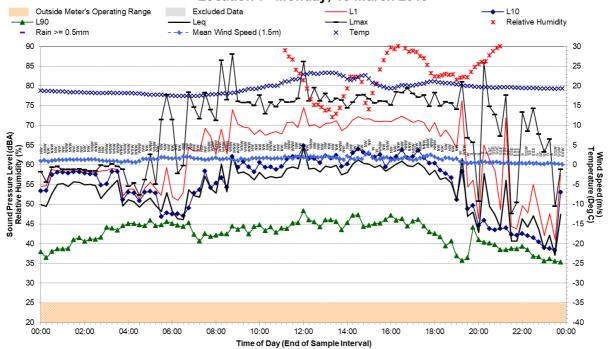


Statistical Ambient Noise Levels

Location I - Sunday, 17 March 2019

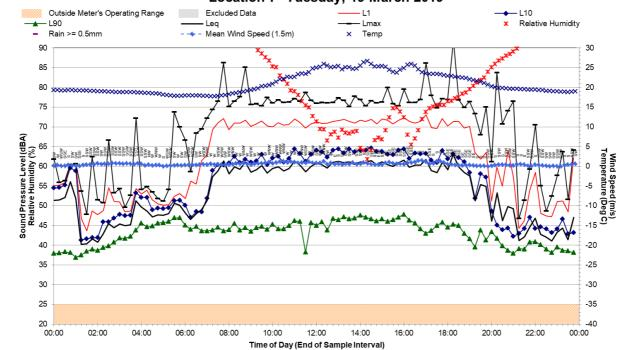


Location I - Monday, 18 March 2019

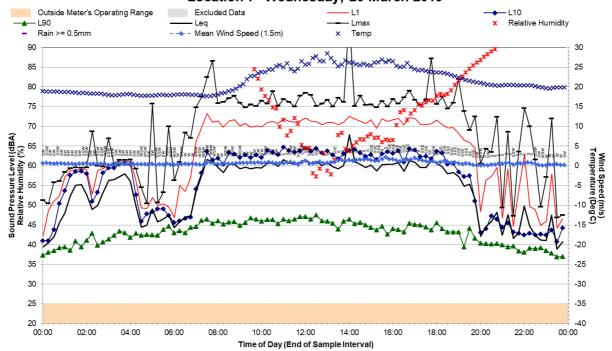


Statistical Ambient Noise Levels

Location I - Tuesday, 19 March 2019

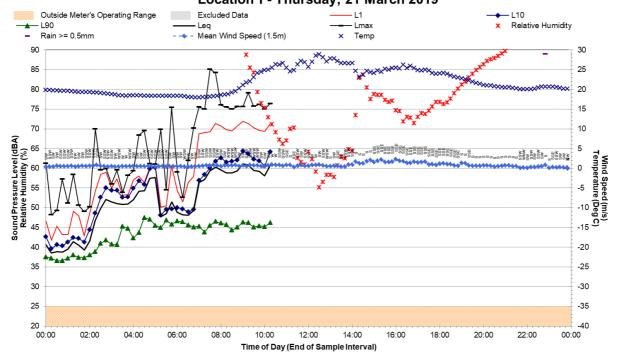




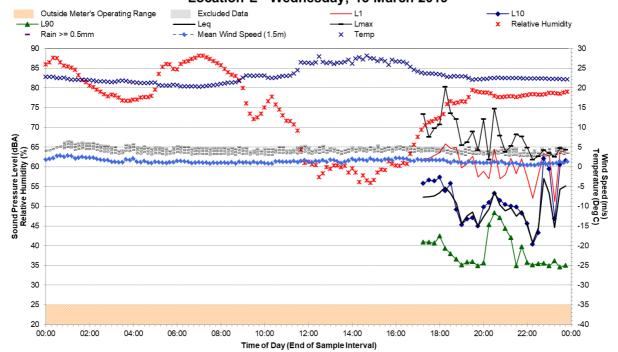


Statistical Ambient Noise Levels

Location I - Thursday, 21 March 2019

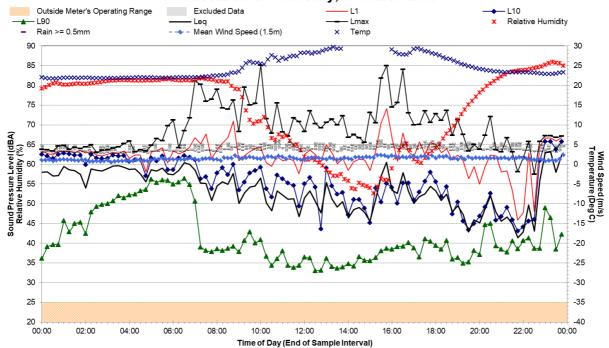


Location L - Wednesday, 13 March 2019

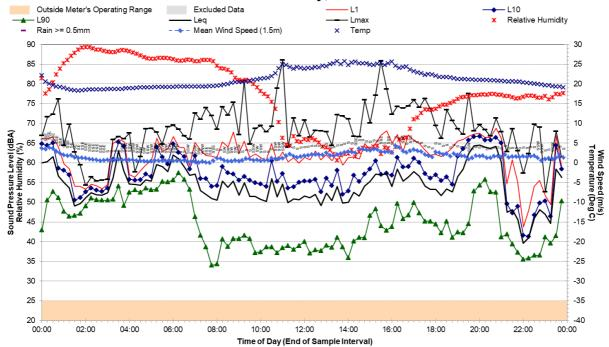


Statistical Ambient Noise Levels

Location L - Thursday, 14 March 2019

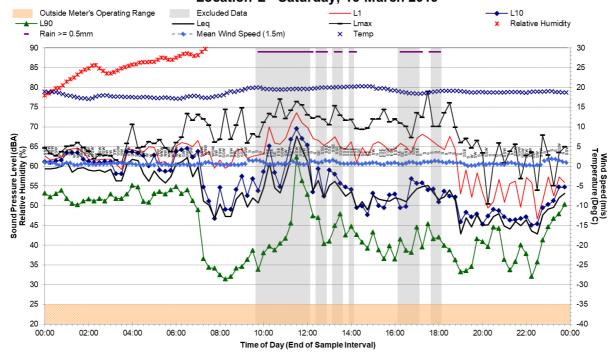


Location L - Friday, 15 March 2019

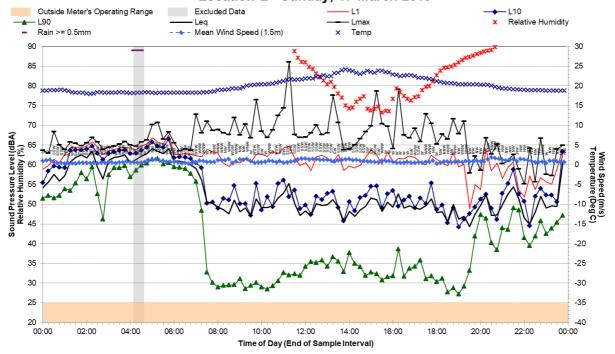


Statistical Ambient Noise Levels

Location L - Saturday, 16 March 2019

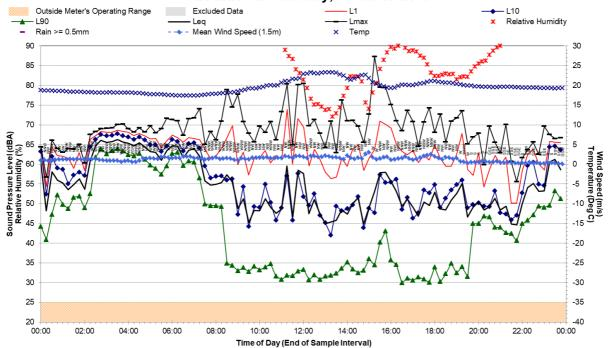


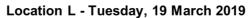
Location L - Sunday, 17 March 2019

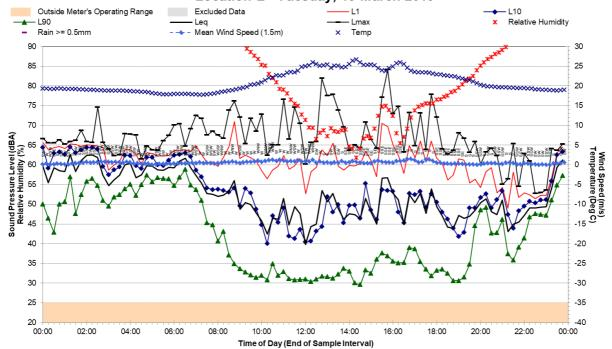


Statistical Ambient Noise Levels

Location L - Monday, 18 March 2019

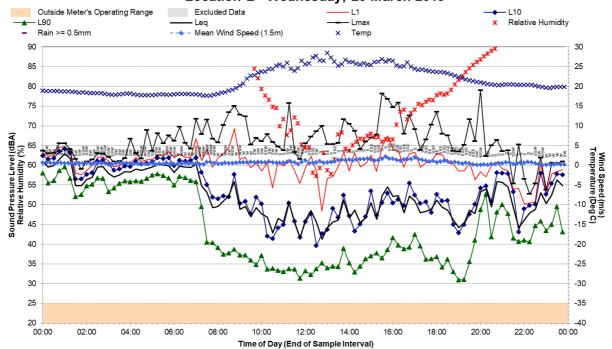


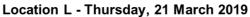


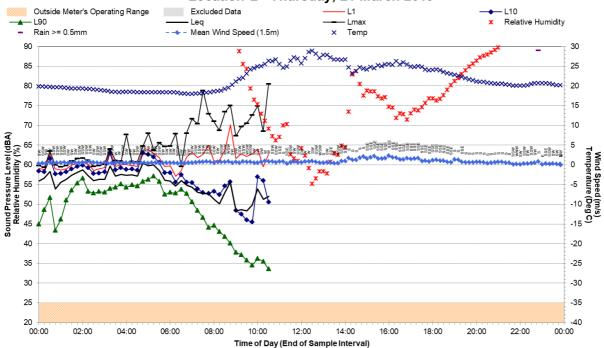


Statistical Ambient Noise Levels

Location L - Wednesday, 20 March 2019







ASIA PACIFIC OFFICES

BRISBANE

Level 2, 15 Astor Terrace Spring Hill QLD 4000 Australia

T: +61 7 3858 4800 F: +61 7 3858 4801

MACKAY

21 River Street Mackay QLD 4740 Australia

T: +61 7 3181 3300

ROCKHAMPTON

rockhampton@slrconsulting.com

M: +61 407 810 417

AUCKLAND

68 Beach Road Auckland 1010 New Zealand

T: +64 27 441 7849

CANBERRA

GPO 410 Canberra ACT 2600 Australia

T: +61 2 6287 0800 F: +61 2 9427 8200

MELBOURNE

Suite 2, 2 Domville Avenue Hawthorn VIC 3122 Australia

T: +61 3 9249 9400 F: +61 3 9249 9499

SYDNEY

2 Lincoln Street Lane Cove NSW 2066 Australia

T: +61 2 9427 8100 F: +61 2 9427 8200

NELSON

5 Duncan Street Port Nelson 7010 New Zealand T: +64 274 898 628

DARWIN

5 Foelsche Street Darwin NT 0800 Australia

T: +61 8 8998 0100 F: +61 2 9427 8200

NEWCASTLE

10 Kings Road New Lambton NSW 2305 Australia

T: +61 2 4037 3200 F: +61 2 4037 3201

TAMWORTH

PO Box 11034 Tamworth NSW 2340 Australia

M: +61 408 474 248 F: +61 2 9427 8200

NEW PLYMOUTH

Level 2, 10 Devon Street East New Plymouth 4310 New Zealand T: +64 0800 757 695

GOLD COAST

Ground Floor, 194 Varsity Varsity Lakes QLD 4227 Australia

M: +61 438 763 516

PERTH

Ground Floor, 503 Murray Street Perth WA 6000 Australia T: +61 8 9422 5900

F: +61 8 9422 5901

TOWNSVILLE

Level 1, 514 Sturt Street Townsville QLD 4810 Australia T: +61 7 4722 8000 F: +61 7 4722 8001

